# North Central Bronx

# **2016**COMMUNITY HEALTH NEEDS ASSESSMENT



### EXECUTIVE SUMMARY Community Health Needs Assessment, 2016 Update

#### Purpose of the Community Health Needs Assessment

This 2016 Community Health Needs Assessment (CHNA) updates the CHNA completed in 2013 to meet the requirements of Section 9007 of the 2010 federal law, The Affordable Care Act ("ACA"). The ACA requires that any tax-exempt, IRS-designated 501(c) (3) hospital complete or update a publicly-available, comprehensive CHNA every three years in order to document the extent to which it understands the unique characteristics and needs of the local communities it serves, and responds to these needs by delivering meaningful and effective community benefit through clinical services and other programming.

#### Required Components

A CHNA report has five required components:

- 1) Definition of community served
- 2) A prioritized description of the significant health needs of the community
- 3) Transparency in the process and methods used to conduct the CHNA, including how it took into account input from the community served and prioritized community health needs
- 4) A description of the resources potentially available to address the identified significant prioritized community health needs
- 5) An evaluation of the impact of actions taken to address the significant health needs identified in the previous CHNA report (June 2013).

A CHNA report is considered complete when it is adopted by a governing body of the facility and made widely available to the public.

#### **Community Served**

NYC Health + Hospitals serve all New Yorkers in every neighborhood in New York City regardless of their ability to pay. Addressing disparity throughout New York City, NYC Health + Hospitals is *the* safety-net for the uninsured and underserved in New York City.

As a share of its total volume, NYC Health + Hospitals provides three times greater share of ambulatory care to the uninsured than other New York City hospitals (27% and 8%, respectively) and twice as many ED visits (29% and 13%, respectively). Medicaid

and uninsured patients together account for nearly twice as many hospital stays compared to other New York City hospitals (66% and 37%, respectively) (chart 1).

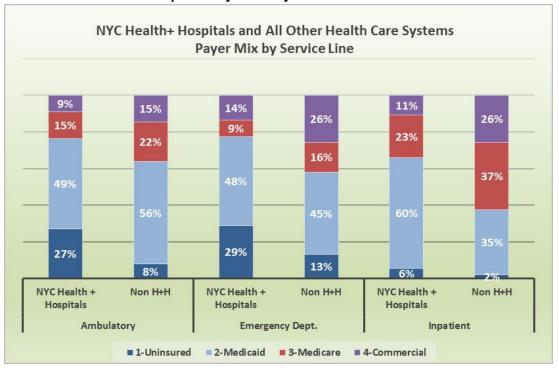


Chart 1: NYC Health + Hospitals Payer Mix by Service

Sources and notes: 2014 Hospital Institutional Cost Report, 2014 DTC Cost Report for HHC using internal data, and 2013 Health Center Cost Report for all other DTCs. Includes all NYC acute, general care hospitals and related wholly owned or controlled community health centers, including HHC DTCs. Discharges exclude normal newborns. ED visits include treat and release, and visits that result in admission. Clinic visits include comprehensive care and primary care visits only.

The service area of individual hospitals in the NYC Health + Hospitals System are identified in Appendix 1. A description of these communities, including demographic characteristics identifying vulnerable populations such as disabled and residency status; and health status such as chronic disease prevalence and the rate of potentially avoidable emergency health care use, is in Appendix 2.

#### **Process and Methods**

The process and methods was designed collaboratively by a work group of facility planning directors and other representatives.

The community served by each acute care facility is defined as the geographic area in which 75% of its ambulatory care patients reside. An initial list of over 40 health needs were identified based on a review of published literature and internal analyses that have been made publically available including the 2013 CHNA and the DSRIP Community Needs Assessment. Incorporating input from other facility representatives and pilot

tested with hospital users, this list was refined to 13 community health needs. Input from facility users (approximately 150 per facility were surveyed), Community Advisory Boards, facility leadership, and the prevalence of these health needs within the community were blended together to prioritize the health needs. The five highest priority community needs were considered *significant*.

#### **Prioritized Significant Community Health Needs**

All 13 identified community health needs were identified as important within the hospitals' communities according to community input. Those considered most significant and their priority order in accordance with regulatory requirements are indicated in blue in the table below. Hypertension/high blood pressure and diabetes are significant community health needs at all hospitals; obesity and heart disease are significant at the majority of hospitals (Chart 2).

**Chart 2: Community Health Need by Hospital** 

	Bellevue	Carter	Coney Island	Elmhurst	Harlem	Jacobi	Kings County	Lincoln	Metro- politan	NCB	Queens	Woodhull
Hypertension/ High Blood Pressure	1	1 (tie)	4	2	1	1	2	1	2	2 (tie)	2	1
Diabetes	5	1 (tie)	1	1	2 (tie)	3	1	3	1	2 (tie)	1	3 (tie)
Obesity	2 (tie)	4 (tie)	6	4 (tie)	9	4	6	6	3	4	5	3 (tie)
Heart Disease, High Cholesterol, Stroke	2 (tie)	3	2 (tie)	4 (tie)	8	5 (tie)	4	4 (tie)	5	6	10 (tie)	5
Mental Illness	4	6 (tie)	8 (tie)	4 (tie)	6	5 (tie)	3	10 (tie)	9	5	3 (tie)	6
Alcohol and/or Drug Use	6	9	10	7	5	9	7 (tie)	2	7	9	6 (tie)	2
Asthma and Other Breathing Issues	8	6 (tie)	8 (tie)	12	2 (tie)	2	9	4 (tie)	4	1	13	7 (tie)
Cancer	7	10	2 (tie)	3	11	8	5	9	8	7	8 (tie)	11
Smoking	11	6 (tie)	5	8	4	7	12	7	12	8	3 (tie)	10
Violence	10	12 (tie)	11	9	10	10	10	8	6	10	6 (tie)	7 (tie)
HIV/AIDS, Hepatitis, STDs	9	11	13	10	7	11	7 (tie)	10 (tie)	10	11	12	7 (tie)
Dementia	12	4 (tie)	7	11	12 (tie)	12	13	12	11	12	10 (tie)	12 (tie)
Premature Births, Low Birth Weight	13	12 (tie)	12	13	12 (tie)	13	11	13	13	13	8 (tie)	12 (tie)

#### Comparison of 2013 and 2016 Significant Community Health Needs

Most of the significant community health needs identified in 2013 were again identified in 2016. In both 2013 and 2016, a large number of hospitals identified diabetes, hypertension/high blood pressure, heart disease, obesity, mental illness and asthma as a significant community health need.

HIV/AIDS and other infectious diseases were considered a significant community health need at five hospitals in 2013, but none considered it among their most significant in 2016. A decrease in importance is consistent with the continued progress in reducing HIV/AIDS diagnoses and deaths in NYC.

Other changes in health needs between 2013 and 2016 are partly attributable to changes in federal requirements regarding methodology (see Process and Methods).

Significant Community Health Needs Identified in 2016 and 2013

	Significant Community Health Needs				
	Number of	Number of			
	Hospitals	Hospitals Identified			
	Identified in 2016	in 2013			
Diabetes	12	12			
Hypertension / High Blood Pressure	12	10			
Heart Disease, High Cholesterol, Stroke	9	10			
Obesity	8	8			
Mental illness	6	10			
Asthma and other Breathing Issues	5	5			
Alcohol and/or Drug Use	3	9			
Cancer	3	6			
Smoking	3	1			
Dementia	1	1			
HIV/AIDS, Hepatitis, STDs	0	5			
Violence	0	2			
Premature Births, Low Birth Weight	0	1			

#### Resources Potentially Available

Appendix 4 is a listing of health and social service organizations available to members of low-income, medically underserved, and other minority populations in the neighborhoods included in the primary service area of NYC Health + Hospitals, by borough and sorted by neighborhood. These populations may experience health disparity or are at risk of not receiving medical care as a result of being uninsured or underinsured or due to geographic, language, financial, immigration status, or other barriers. Organization services provided are arranged accordingly into the following categories: Dental, Vision, Adult Day Health, Health center, Insurance enrollment, Home Health, Hospital, Nursing Home, Prescription Drug, Immigration Support, Mental Health-Inpatient, Mental Health-Ambulatory, Substance Use, Social Services, Financial Assistance, and Wellness/Prevention.

#### **Evaluation of 2013 Implementation Plan**

NYC Health + Hospitals evaluated each hospital's 2013 Implementation Plan and the impact of specific interventions that addressed identified health care needs (Appendix 3). Included in the evaluation is a list of the significant health needs identified in 2013, a description of the planned activities that addressed each of the health needs, an indication whether the planned activity was implemented, the target population and goal of the activity, and the impact or outcome of the activity.

#### 2016 Implementation Strategy

The 2016 CHNA Implementation Strategy due in November 2016 will be designed to address the prioritized significant community health needs identified in the 2016 CHNA and must be adopted by the hospital's governing body.

#### PROCESS AND METHODS

#### **Community Served**

Each hospital's primary and secondary service area is defined as the zip codes that comprise the residence of 50%, 75% of its ambulatory patients, respectively.

#### **Community Input**

Community input was obtained using three different strategies:

#### 1) Community Advisory Board

Community Advisory Boards (CAB) are the formal and direct links between each NYC Health + Hospitals facility and its patients and local advocates. The CAB members, consisting of residents, patients and community workers, represent the views of the community in the health care facility's decision making-process to ensure access to the best possible medical care in their communities. The CAB members provide vital insight on the development of facility plans and programs, as well as keep the community informed of NYC Health + Hospitals' goals and objectives. All hospitals in the NYC Health + Hospitals system have a CAB which meets on a regular basis.

The CHNA report and process was presented to each CAB individually. A survey was administered anonymously and confidentially to each CAB member which asked them to indicate the relative importance of each of the 13 identified community health needs in their community (see survey instrument in appendix 6). These responses were coded for inclusion in the prioritization matrix. CAB members were also asked to provide additional input beyond the survey question.

#### 2) Facility Users

NYC Health + Hospitals engaged approximately 150 adult facility users from each hospital throughout the main facility and within community-based clinic sites. These individuals completed a survey anonymously and confidentially with questions focused on demographics, health insurance status, language preferences, health concerns, primary and preventive health care utilization, barriers in obtaining ambulatory care and reasons for use of emergency care. Respondents were also asked to indicate the relative importance of each of the 13 identified community health needs in their community. These responses were coded for inclusion in the prioritization matrix.

Surveys were self-administered or administered by facility staff. The surveys were translated into NYC Health + Hospitals' top 7 languages: Bengali, Chinese (simplified),

Haitian-Creole, French, Polish, Russian and Spanish. Participants received a two-trip Metrocard valued at \$5.50 for completing the survey (see survey instrument in Appendix 5).

#### 3) Additional Community Engagement

NYC Health + Hospitals completed a community needs assessment in December 2014 as a requirement to participate in the Delivery System Reform Incentive Payment (DSRIP) program, a statewide initiative that focuses on improving health care delivery promoting community-level collaborations to ensure that Medicaid and uninsured populations receive culturally competent, highly integrated, well-coordinated, and easily accessible health services. As part of this needs assessment, the system collaborated with government agencies, numerous community organizations, engaged experts in the community and conducted focus groups with vulnerable populations. Key informant interviews were conducted with community experts having population-specific expertise, including particular immigrant groups, older adults, children and adolescents or expertise in specific issues, including supportive housing, care coordination, corrections, and homelessness (conducted as part of the NYC Health + Hospitals DSRIP Community Needs Assessment). Focus groups were conducted with community members recruited by community organizations which included targeted vulnerable groups such as older adults, local immigrant groups, LGBTQ and individuals with disabilities.

#### <u>Additional Resources</u>

#### 4) Facility Leadership

Hospital leadership were engaged to support the initial identification of potential community health needs, and refine the list to 13 needs which were used in hospital user and CAB member surveys. In addition, a survey was administered to hospital leaders which asked them to indicate the relative importance of each of the 13 identified community health needs in their service area (see survey instrument in Appendix 6). Finally, hospital leaders were asked to review the list of significant health needs identified by the CHNA process.

5) Publically available community health, socio-demographic, economic data
The CHNA work group reviewed all publically available data and supplemented with
review of public health literature prepared by New York City of Department of Health
and Mental Hygiene (including Take Care New York 2020); New York State Department
of Health (including NYS Prevention Agenda 2013-2018); federal agencies, Centers for

Disease Control and Prevention and Healthy People 2020. Sources of Data and Brief Description include:

- American Academy of Family Physicians UDS Mapper
  - UDS Mapper provides ZIP code-level age-adjusted mortality estimates and prevalence estimates on health care access and chronic condition.
     Can be accessed at: http://www.udsmapper.org/.
- Emory University Rollins School of Public Health AIDSVu
  - AIDSVu provides ZIP code-level incidence and prevalence data on HIV/AIDS as of 2012. Can be accessed at: http://aidsvu.org/.
- New York State Department of Health Cancer Registry
  - The NYS Cancer Registry provides ZIP code-level age-adjusted estimates on incidence of the top malignant cancers (colorectal, female breast, lung and bronchus and prostate) as of 2008-2012. Can be accessed at: https://www.health.ny.gov/statistics/cancer/registry/zipcode/index.htm.
- New York State Department of Health DSRIP Performance data
  - The New York State Department of Health provides key statistics on the health care utilization and health status of Medicaid beneficiaries in calendar year 2012. Can be accessed at: https://www.health.ny.gov/health\_care/medicaid/redesign/dsrip/performan ce\_data/.
- New York State Department of Health Vital Statistics
  - NYS Vital Statistics provides ZIP-code level key perinatal statistics including access to prenatal care and birth outcomes as of 2011-2013.
     Can be accessed at:
    - http://www.health.ny.gov/statistics/chac/perinatal/county/2011-2013/.
- New York Department of Health and Mental Hygiene (DOHMH) Community Health Survey (CHS)
  - CHS is a telephone survey conducted annually by DOHMH and provides data on the health of New Yorkers, including prevalence estimates on a broad range of chronic condition, health care utilization and other behavioral risk factors. 2010 through 2014 data are used in this report. Can be accessed at: https://a816healthpsi.nyc.gov/epiquery/CHS/CHSXIndex.html.
- New York Department of Health and Mental Hygiene Vital Statistics
  - DOHMH vital statistics data provides 2013 age-adjusted mortality data by cause and by neighborhood. Can be accessed at https://a816healthpsi.nyc.gov/epiquery/VS/index.html.
- United States Census American Community Survey (ACS) 5-year estimates

 ACS provides ZIP code-level demographic, economic, social and housing data as of 2008-2012, and 2010-2014. Can be accessed at: http://factfinder.census.gov/faces/nav/jsf/pages/index.xhtml.

#### **Process and Criteria to Identify Health Needs**

A work group composed of central office corporate planning staff, facility planning directors and other facility representatives from all hospitals in the NYC Health + Hospitals system was formed in April 2015 and met monthly to coordinate and conduct the CHNA process. To identify community health needs, the work group reviewed documentation from city, state and federal public health resources, including but not limited to Take Care New York 2020, New York State Prevention Agenda 2013-2018 and Healthy People 2020. The work group also reviewed facility 2013 CHNA and NYC Health + Hospitals DSRIP Community Needs Assessment reports. From this literature review, a list of over 40 potential community health needs were identified. To refine the list, the work group solicited input from other facility representatives and pilot tested the list with hospital users using a survey. The result of this process identified 13 community health needs as indicated below (note: this is not in priority order):

- 1. Heart disease, high cholesterol, stroke
- 2. Cancer
- 3. Diabetes
- 4. Asthma and other breathing issues
- 5. Hypertension/ high blood pressure
- 6. Violence
- 7. Mental illness and psychiatric disorders
- 8. Dementia including Alzheimer's
- 9. Obesity
- 10. Premature births, low birth weight
- 11. HIV, Hepatitis, STDs
- 12. Alcohol and/or drug use
- 13. Smoking

#### **Prioritization of Community Health Needs**

Hospitals developed their facility specific community health needs prioritization by ranking the community needs as determined by facility users, CAB members, hospital leaders, and the prevalence of the conditions within their respective communities — independently - to create an overall blended rank score of each community health need.

Facility users, CAB members, and hospital leaders completed a survey which asked them to rate each of the community health needs using the criteria: "Very Serious" = 3; "Somewhat Serious" = 2; "Not Serious" = 1. The option, "Don't Know/Not Applicable" was also provided and were excluded for that health need score.

Condition prevalence within the hospital service area was also a considered in prioritizing the community health needs. A 'z' score, which represents the distance/variance between the raw score (service area average) and the population mean (citywide average) in units of the standard deviation was calculated for each condition prevalence. A positive number suggests that service area experiences more prevalence in the area than the rest of the city, while a negative number suggest that there is less prevalence in the area relative to other NYC neighborhoods.

Each of the community health needs were assigned a rank from 1 to 13 by each of the three groups – hospital users, CAB members, and hospital leaders – based on their survey results. Community health needs were also assigned a rank from 1 to 13 based on their prevalence, using 'z' scores. Finally, each of the four ranks (Users, CAB members, hospital leaders, and prevalence) were added together and health issues were re-ranked based on their overall score.

Community health needs that were considered *significant* were ranked among the top five of identified needs. The final list, including the identified significant community health needs, were reviewed by hospital leadership.

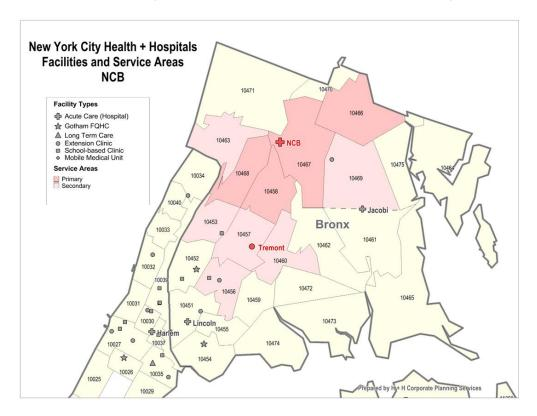
#### <u>APPROVAL</u>

The Community Health Needs Assessment, 2016 Update, was adopted by the Board of Directors of NYC Health + Hospitals on June 30, 2016.

Written comments may be submitted via email to: chna@nychhc.org

### Appendix 1: Description of NYC Health + Hospitals / North Central Bronx and Community Served

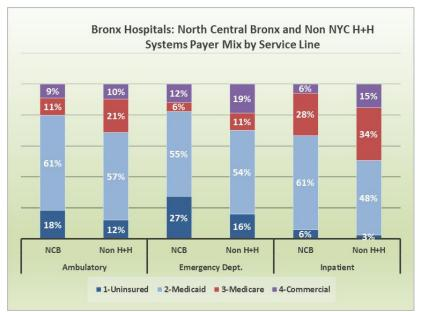
NYC Health + Hospitals / North Central Bronx, a fixture in the Bronx Norwood community, is located in the Fordham-Bronx Park area (Zip code 10467), with a service area that encompasses Crotona/Tremont, Fordham/Bronx Park, Highbridge/Morrisania, Kingsbridge/Riverdale, and Northeast Bronx.<sup>1</sup> The map below shows the primary service area in red and the secondary service area in light red. The hospital's sites are labeled in red and other NYC Health + Hospitals' inpatient and outpatient sites are in labeled in gray. The NYC Health + Hospitals / North Central Bronx service area encompasses many neighborhoods that the federal Health Resources and Services Administration (HRSA) has identified as being medically underserved and/or or having a shortage of health providers (HPSA).<sup>2</sup> NYC Health + Hospitals / North Central Bronx is specifically located in special population (Medicaid) Dental, Mental Health, Primary Care HPSAs and the Bedford Park medically underserved area.



<sup>&</sup>lt;sup>1</sup> Primary and Secondary Service area is defined as the Zip codes that comprise the residence of 50% and 75% of its ambulatory patients, respectively. NCB's primary and secondary service area includes Zip codes: 10453, 10456, 10457, 10458, 10460, 10463, 10466, 10467, 10468, and 10469.

<sup>&</sup>lt;sup>2</sup> A Medically Underserved Area /Population (MUA/P) designation applies to a neighborhood or collection of census tracts based on four factors: the ratio of primary medical care physicians per 1,000 population, infant mortality rate, percentage of the population with incomes below the poverty level, and percentage of the population age 65 or over. A Healthcare Provider Shortage Area (HPSA) is a collection of census tracts that has been designated as having a shortage of health professionals. There are three categories of HPSAs: primary care (shortage of primary care clinicians), dental (shortage of oral health professionals), and mental health (shortage of mental health professionals).

NYC Health + Hospitals / North Central Bronx provides a disproportionate share of services for the borough's low income and uninsured population. In 2014, 18% of its ambulatory visits, and 27% of its ED visits were uninsured compared to 12% and 16% at Voluntary hospitals in Bronx. In addition, 67% of its inpatient discharges were either uninsured or enrolled in Medicaid, compared to 51% at Voluntary hospitals in Bronx.



Sources and Notes: 2014 Hospital Institutional Cost Report, 2014 DTC Cost Report for HHC using internal data, and 2013 Health Center Cost Report for all other DTCs. Includes all NYC acute, general care hospitals and related wholly owned or controlled community health centers, including HHC DTCs. Discharges exclude normal newborns. ED visits include treat and release, and visits that result in admission. Clinic visits include comprehensive care and primary care visits only.

#### Facility Size and Patient Volume

With 56,460 patients and 221,839 encounters (FY 2015), NYC Health + Hospitals / North Central Bronx is a full service hospital with 213 certified beds. In FY 2015, it had 6,800 discharges including 600 newborn deliveries, 53,000 Emergency Department visits, and 162,000 ambulatory visits.

#### **Inpatient Services**

	Certified Beds	Discharges
General Care	143	4,929
Newborn		605
Psychiatric	70	1,303
Total	213	6,837

Source: Internal financial data, FY 2015. Beds are current as of 2/2016.

#### **Emergency Department Services**

	Visits
General	48,869
Psychiatric, includes CPEP	4,161
Total visits	53,030

Source: Internal financial data, FY 2015. Includes visits that result in admissions.

#### **Ambulatory Services**

Site	Primary Care	Dental	Specialty Care	Mental Health	Chemical Dependency	Total
North Central Bronx						
Hospital	79,083	13,942	48,633	15,736		157,394
Tremont Health Center	4,604					4,604
Total NCB	83,687	13,942	48,633	15,736		161,998

Primary Care includes adult and pediatric primary care and women's health services. Specialty includes adult and pediatric specialties, surgeries, ophthalmology, ancillaries and occupational health. Source: internal financial data, FY 2015.

#### **Patient Demographics**

Sixty-four percent (64%) of NYC Health + Hospitals / North Central Bronx patients are female and 36% are male. Among total patients, 24% are under age 21; 36% are ages 21-44; 29% are ages 45-64; and 11% are aged 65 and older. System wide, fifty-seven percent (57%) of patients are female and 43% are male. 19% are under age 21; 31% are ages 21-44; 34% are ages 45-64; and 15% are aged 65 and older.

#### **Patient Encounters by Age**

Age Group	%
0-4	9%
5-10	7%
11-14	3%
15-18	3%
19-20	2%
21-44	36%
45-54	15%
55-64	14%
65-74	7%
75-84	3%
85+	1%
Total	100%

Source: Internal financial data, FY2015

The hospital is racially diverse, with 42% of patients identifying as Hispanic or Latino; 32% as Black Non-Hispanic; 7% as Asian or Other Pacific Islander; 5% as Multi-Race/Other; 4% as White Non-Hispanic; and 6% of patients declining identification. System wide, 40% of patients identified as Hispanic or Latino; 34% as Black Non-Hispanic; 8% as White Non-Hispanic; 7% as Multi-Race/Other; 6% as Asian or Other Pacific Islander; and 5% of patients declining identification.

#### **Patient Encounters by Race/ Ethnicity**

Race/ Ethnicity	%
Hispanic or Latino	41.9%
Black Non-Hispanic	31.5%
Asian/ Pacific	7.2%
Islander	
Patient Decline	6.4%
Multi Race/Other	4.9%
American Indian or	4.1%
Native	
White Non-Hispanic	4.0%
Total	100%

Source: Internal financial data, FY2015

# **Appendix 2: Demographic and Population Health Statistics by Neighborhood**

### Table of Contents

Table 1. Key Demographic Factors	18
Table 2. Disability by Numbers of Disability and Type	19
Table 3. Potentially Preventable ED Visits (PPV)	20
Table 4. Medicaid Beneficiaries with a Respiratory Clinical Risk Grouping Condition	21
Table 5. Medicaid Beneficiaries with a Cardiovascular Clinical Risk Grouping Condition	22
Table 6. Medicaid Beneficiaries with a Congestive Heart Failure Condition Diagnosis	23
Table 7. Medicaid Beneficiaries with a Diabetes Clinical Risk Grouping Condition	24
Table 8. Medicaid Beneficiaries with a Mental Health Clinical Risk Grouping Condition	25
Table 9. Medicaid Beneficiaries with a Substance Use Clinical Risk Grouping Condition	26
Table 10. Medicaid Beneficiaries with a HIV/AIDS Condition Diagnosis	27
Table 11. Maternal and Child Health Indicators	28

**Table 1. Key Demographic Factors** 

	ey Demographic Factors	%	%	%	%	Average	%
		Population	Population	Population	Population	Jail Rate	Population
		below 100%	Non-US	≥ 25 years	Speaking	(Per	Living with
		Federal	Citizen	with Less	English	100,000)	a Disability
		Poverty		than HS	"Less than	'	
		Level		Education	Well"		
NYS		14.9%	10.5%	15.1%	13.4%	382	10.7%
NYC		19.8%	17.7%	20.5%	23.2%	868	10.3%
UHF Neighb							
Bronx	Hunts Point/Mott Haven	43.1%	19.2%	44.4%	36.3%	2,219	17.3%
Bronx	Crotona/Tremont	39.3%	23.8%	38.7%	32.2%	1,903	14.6%
Bronx	Highbridge/Morrisania	38.3%	22.4%	39.1%	32.8%	2,107	15.4%
Kings	East New York	32.8%	16.0%	27.0%	14.0%	1,907	8.9%
Kings	Williamsburg/Bushwick	32.5%	19.9%	37.2%	32.2%	1,793	10.5%
New York	East Harlem	31.8%	16.4%	32.2%	23.6%	2,250	14.1%
Bronx	Fordham/Bronx Park	31.3%	23.0%	31.3%	28.2%	1,320	13.4%
Kings	Greenpoint	28.5%	12.2%	18.6%	23.9%	540	7.2%
Kings	Sunset Park	28.4%	34.3%	45.7%	51.8%	482	8.1%
New York	Central Harlem/Morningside Hgt	27.7%	13.3%	19.8%	12.7%	2,124	12.9%
Kings	Bedford/Stuy/Crown Heights	27.1%	13.7%	20.0%	7.0%	2,129	10.6%
New York	Washington Hgts/Inwood	25.8%	26.0%	30.9%	37.9%	1,135	11.9%
Kings	Borough Park	25.2%	20.1%	24.4%	37.5%	225	9.4%
Bronx	Pelham/Throgs Neck	21.8%	14.3%	26.2%	21.3%	911	11.1%
Richmond	Port Richmond	21.6%	12.7%	16.6%	14.1%	1,302	9.4%
Queens	Rockaway	21.4%	11.3%	21.4%	14.1%	1,277	12.7%
New York	Union Sq./Lower Eastside	21.4%	14.3%	21.6%	22.5%	705	11.1%
Kings	Coney Island/Sheepshead Bay	18.2%	14.6%	18.6%	40.3%	567	14.5%
Queens	West Queens	18.2%	35.1%	29.5%	47.0%	400	8.0%
Kings	Flatbush/E. Flatbush	18.1%	20.4%	17.2%	14.0%	926	7.9%
Richmond	Stapleton/St. George	17.0%	12.0%	17.3%	16.1%	1,068	10.5%
Kings	Downtown/Heights/Slope	16.3%	9.3%	11.7%	10.4%	851	8.0%
Queens	Long Island City/Astoria	16.1%	21.6%	18.1%	27.8%	475	9.3%
Bronx	Northeast Bronx	15.4%	13.4%	19.7%	8.9%	761	11.7%
Queens	Jamaica	15.3%	18.5%	20.1%	16.4%	1,118	10.9%
Bronx	Kingsbridge/Riverdale	15.1%	12.0%	17.5%	20.1%	402	12.0%
Kings	Bensonhurst/Bay Ridge	14.7%	15.7%	21.8%	34.3%	283	10.0%
Queens	Fresh Meadows	14.1%	15.9%	12.9%	25.7%	300	9.8%
Queens	Flushing/Clearview	13.0%	25.8%	20.0%	40.8%	200	9.5%
Kings	Canarsie/Flatlands	12.9%	12.6%	13.4%	13.4%	616	9.3%
New York	Lower Manhattan	12.4%	18.1%	9.3%	12.7%	527	6.1%
Queens	Ridgewood/Forest Hills	12.4%	17.8%	14.5%	25.3%	273	9.1%
New York	Upper West Side	12.0%	11.2%	6.2%	7.7%	446	9.4%
Queens	Southwest Queens	11.9%	18.6%	20.9%	18.5%	442	10.0%
New York	Chelsea/Clinton	11.7%	14.3%	6.6%	9.1%	601	8.7%
New York	Greenwich Village/Soho	10.5%	12.5%	9.3%	12.4%	299	6.7%
New York	Gramercy Park/Murray Hill	8.7%	12.6%	2.5%	6.9%	283	6.8%
Richmond	Willowbrook	8.2%	6.3%	10.7%	11.1%	282	10.0%
Queens	Bayside/Little Neck	7.9%	13.3%	10.5%	27.0%	141	9.1%
Queens	Southeast Queens	7.4%	13.2%	13.2%	12.1%	507	9.1%
New York	Upper East Side	6.9%	11.2%	3.5%	5.7%	162	6.8%
Richmond	South Beach/Tottenville S. Census American Community St	5.6%	3.5%	8.8%	7.8%	294	9.2%

Sources: U.S. Census American Community Survey (ACS), 2008-2012; New York City Department of Corrections Jail Admissions, 2007-2012, Via Gothamist.

Table 2. Disability by Numbers of Disability and Type

		% ≥Two Disability	% One Disability	% Self Care	% Indep- endent Living	% Cogn- itive	% Ambulatory	% Vision	% Hearing
NYS		5.3%	5.6%	2.5%	5.3%	4.2%	6.5%	1.9%	4.0%
NYC		5.4%	5.0%	2.7%	5.4%	4.1%	6.8%	2.1%	3.4%
<b>UHF Neighb</b>	oorhoods								
Kings	Coney Island/Sheepshead Bay	9.6%	5.0%	5.6%	10.2%	6.6%	10.7%	3.8%	6.0%
Bronx	Hunts Point/Mott Haven	8.6%	8.8%	3.6%	8.4%	8.9%	11.1%	3.8%	3.3%
Bronx	Highbridge/Morrisania	7.7%	7.7%	3.3%	7.1%	7.5%	10.1%	3.1%	2.9%
Bronx	Crotona/Tremont	7.6%	7.1%	3.2%	7.5%	7.5%	9.1%	2.8%	3.2%
New York	East Harlem	7.5%	6.8%	3.6%	7.1%	6.7%	9.2%	3.3%	3.6%
Queens	Rockaway	6.6%	6.5%	3.6%	7.4%	5.6%	8.3%	3.2%	3.9%
New York	Central Harlem/Morningside Hgt	6.3%	6.7%	2.9%	5.9%	4.8%	9.0%	2.6%	2.6%
Bronx	Fordham/Bronx Park	6.3%	7.2%	2.5%	6.1%	6.6%	8.2%	2.6%	2.8%
New York	Washington Hgts/Inwood	6.2%	5.8%	3.1%	5.9%	4.6%	8.0%	2.4%	2.8%
New York	Union Sq./Lower Eastside	6.2%	5.0%	2.9%	5.5%	4.5%	7.4%	2.2%	4.2%
Bronx	Northeast Bronx	6.1%	5.8%	2.8%	5.8%	4.6%	7.8%	2.8%	3.8%
Bronx	Pelham/Throgs Neck	5.9%	5.2%	2.7%	6.1%	4.6%	7.3%	2.3%	3.5%
Bronx	Kingsbridge/Riverdale	5.9%	6.5%	3.1%	5.7%	5.1%	7.3%	2.2%	4.3%
Kings	Williamsburg/Bushwick	5.7%	4.8%	2.9%	5.9%	4.8%	7.3%	2.3%	2.3%
Kings	Bensonhurst/Bay Ridge	5.7%	4.4%	3.1%	6.5%	3.7%	6.6%	1.7%	4.4%
Richmond	Stapleton/St. George	5.5%	5.1%	3.0%	6.6%	3.8%	6.8%	1.7%	3.3%
Kings	Borough Park	5.5%	3.9%	3.2%	6.5%	4.0%	6.7%	2.0%	3.3%
Queens	Jamaica	5.5%	5.5%	2.7%	5.5%	3.9%	7.0%	2.6%	3.3%
Kings	Bedford/Stuy/Crown Heights	5.2%	5.4%	2.6%	5.3%	3.9%	6.9%	3.0%	2.6%
Queens	Southwest Queens	5.2%	4.8%	2.7%	5.6%	3.6%	6.3%	2.3%	3.7%
Queens	Flushing/Clearview	5.2%	4.4%	2.6%	5.0%	3.1%	6.5%	1.4%	4.4%
Richmond	Willowbrook	5.1%	5.0%	2.6%	6.0%	3.2%	6.9%	1.0%	3.5%
Kings	Canarsie/Flatlands	5.1%	4.2%	2.9%	5.5%	3.5%	6.3%	2.2%	3.3%
Queens	Fresh Meadows	4.9%	5.0%	2.3%	4.9%	3.1%	6.8%	1.9%	4.1%
Queens	Long Island City/Astoria	4.8%	4.5%	2.3%	4.8%	3.1%	6.2%	1.3%	3.3%
Queens	Ridgewood/Forest Hills	4.8%	4.4%	2.5%	5.3%	3.2%	6.3%	1.7%	3.9%
Queens	Bayside/Little Neck	4.7%	4.5%	2.2%	4.9%	2.8%	5.6%	1.8%	4.2%
Kings	East New York	4.5%	4.3%	2.4%	5.2%	3.7%	6.0%	2.2%	2.2%
Richmond	South Beach/Tottenville	4.5%	4.7%	2.1%	4.8%	2.9%	6.0%	1.1%	3.3%
Richmond	Port Richmond	4.5%	5.0%	2.1%	4.8%	3.9%	5.8%	1.3%	2.8%
Kings	Sunset Park	4.4%	3.8%	2.3%	4.8%	4.0%	5.2%	1.8%	2.5%
New York	Upper West Side	4.4%	5.1%	2.4%	4.2%	3.3%	5.9%	1.7%	4.3%
Queens	Southeast Queens	4.3%	4.9%	2.2%	4.8%	3.4%	5.4%	1.5%	3.4%
Kings	Downtown/Heights/Slope	4.2%	4.0%	1.8%	3.8%	3.3%	5.1%	1.6%	2.6%
Kings	Greenpoint	4.2%	3.1%	2.5%	4.4%	3.4%	5.0%	1.9%	2.6%
Queens	West Queens	4.0%	4.2%	1.9%	3.8%	2.9%	5.1%	1.7%	2.9%
Kings	Flatbush/E. Flatbush	3.9%	4.0%	2.0%	4.2%	3.0%	5.2%	1.6%	2.5%
New York	Chelsea/Clinton	3.9%	4.8%	1.7%	3.1%	2.9%	4.9%	1.9%	3.5%
New York	Lower Manhattan	3.3%	2.9%	1.8%	3.4%	2.9%	4.1%	1.0%	2.4%
New York	Gramercy Park/Murray Hill	3.1%	3.8%	1.4%	3.1%	2.5%	3.7%	1.3%	3.4%
New York	Upper East Side	3.0%	3.8%	1.6%	3.0%	2.1%	4.5%	1.1%	4.1%
New York	Greenwich Village/Soho	3.0%	3.8%	1.5%	3.0%	2.2%	3.8%	1.1%	3.6%

Sources: U.S. Census American Community Survey (ACS), 2008-2012.

\*Self-Care – Difficulty bathing or dressing; Independent Living – Difficulty with errands; Cognitive – Difficulty remembering, concentrating, making decisions; Ambulatory – Difficulty walking or climbing stairs; Vision – Blind or serious difficulty seeing; Hearing – Deaf of having serious difficulty hearing

Table 3. Potentially Preventable ED Visits (PPV)

	entially Preventable ED vis	Medicaid	PPV Total	PPV	Rate per	Rate per	Observe	Observe
		Populatio	(Observe	Total	100 ED	100 ED	d (/) Risk	d (-)
		n	d)	(Risk-	Visits	Visits	Adjuste	Risk-
				Adjusted	(Observe	(Risk-	d	Adjuste
				Expecte	d)	Adjusted	Expecte d Ratio	d
				d)		Expecte d)	d Ratio	Expecte d Gap
						u)		Total
NYS		5,852,016	2,111,517	2,069,915	36.08			(41,602)
NYC		3,600,712	1,192,918	1,184,340	33.13	32.89	1.01	(8,578)
<b>UHF Neighbo</b>	rhoods							, ,
Brooklyn	Bedford/Stuy/Crown Heights	167,295	74,035	62,671	44.25	37.46	1.18	(11,364)
Manhattan	Central Harlem/Morningside	80,517	44,215	37,872	54.91	47.04	1.17	(6,343)
	Hgt							/- · ·
Brooklyn	Flatbush/E. Flatbush	135,879	44,131	37,935	32.48	27.92	1.16	(6,196)
Bronx	Highbridge/Morrisania	157,126	67,220	59,232	42.78	37.70	1.13	(7,988)
Bronx	Crotona/Tremont	158,677	68,998	60,948	43.48	38.41	1.13	(8,050)
Brooklyn Bronx	East New York Hunts Point/Mott Haven	117,951	47,135	41,721	39.96	35.37	1.13	(5,414)
Bronx	Northeast Bronx	102,277 75,259	44,460 31,979	39,547 28,647	43.47 42.49	38.67 38.06	1.12 1.12	(4,913) (3,332)
Brooklyn	Canarsie/Flatlands	68,942	18,647	16,896	27.05	24.51	1.12	(1,751)
Bronx	Fordham/Bronx Park	159,307	71,626	65,539	44.96	41.14	1.09	(6,087)
Manhattan	East Harlem	65,233	35,244	32,424	54.03	49.70	1.09	(2,820)
Staten	Port Richmond	28,494	13,493	12,448	47.35	43.68	1.08	(1,045)
Island		, ,	, , , , ,	, -				( , /
Brooklyn	Williamsburg/Bushwick	128,546	52,742	48,737	41.03	37.91	1.08	(4,005)
Queens	Rockaway	52,726	18,553	17,206	35.19	32.63	1.08	(1,347)
Manhattan	Washington Hgts/Inwood	143,654	45,340	42,657	31.56	29.69	1.06	(2,683)
Bronx	Pelham/Throgs Neck	139,468	53,267	50,796	38.19	36.42	1.05	(2,471)
Manhattan	Chelsea/Clinton	33,364	20,526	19,607	61.52	58.77	1.05	(919)
Brooklyn	Downtown/Heights/Slope	58,328	23,408	22,661	40.13	38.85	1.03	(747)
Staten	Stapleton/St. George	46,913	19,397	18,980	41.35	40.46	1.02	(417)
Island	0 11 10	04.44.4	40.400	40.407	00.54	00.00	4.04	(00)
Queens	Southeast Queens	61,114	16,199	16,107	26.51	26.36	1.01	(92)
Bronx	Kingsbridge/Riverdale Upper West Side	29,994 31,538	9,287 15,536	9,270 15,657	30.96 49.26	30.91 49.64	1.00 0.99	(17) 121
Manhattan Queens	Jamaica	134,719	45,813	46,355	34.01	34.41	0.99	542
Manhattan	Gramercy Park/Murray Hill	9,909	4,922	4,996	49.67	50.42	0.99	74
Staten	South Beach/Tottenville	31,842	8,390	8,728	26.35	27.41	0.96	338
Island	Court Bodon, Follorivino	01,012	0,000	3,720	20.00		0.00	000
Brooklyn	Greenpoint	49,140	9,112	9,485	18.54	19.30	0.96	373
Queens	Ridgewood/Forest Hills	76,683	17,730	19,134	23.12	24.95	0.93	1,404
Queens	Long Island City/Astoria	71,860	21,041	22,873	29.28	31.83	0.92	1,832
Staten	Willowbrook	20,710	5,004	5,581	24.16	26.95	0.90	577
Island		45.515				65.55		
Manhattan	Upper East Side	13,219	4,674	5,224	35.36	39.52	0.89	550
Queens	West Queens	229,929	68,271	77,793	29.69	33.83	0.88	9,522
Queens Manhattan	Southwest Queens Lower Manhattan	124,369	33,190	38,415	26.69	30.89	0.86	5,225
Brooklyn	Coney Island/Sheepshead	12,194 136,183	5,744 23,227	6,673 27,800	47.11 17.06	54.72 20.41	0.86 0.84	929 4,573
DIOOKIYII	Bay	150,165	23,221	21,000	17.00	ZU.41	0.04	4,573
Brooklyn	Borough Park	195,905	26,744	33,459	13.65	17.08	0.80	6,715
Brooklyn	Bensonhurst/Bay Ridge	80,319	11,180	14,859	13.92	18.50	0.75	3,679
Queens	Fresh Meadows	34,877	7,591	10,201	21.77	29.25	0.74	2,610
Manhattan	Union Sq./Lower Eastside	81,104	22,872	30,851	28.20	38.04	0.74	7,979
Brooklyn	Sunset Park	99,590	16,971	24,170	17.04	24.27	0.70	7,199
Manhattan	Greenwich Village/Soho	14,323	3,334	5,174	23.28	36.12	0.64	1,840
Queens	Bayside/Little Neck	19,932	2,236	3,724	11.22	18.68	0.60	1,488
Queens	Flushing/Clearview	116,900	17,342	29,251	14.83	25.02	0.59	11,909

Potentially Preventable Visits (PPVs), based on proprietary 3M software, are emergency visits for ambulatory care sensitive conditions (ACSC) that may result from a lack of adequate access to care or ambulatory care coordination. These ambulatory sensitive conditions could be reduced or eliminated with adequate patient monitoring and follow up. Unlike with PQIs, which can be disease specific, there is only one PPV indicator which represents all potentially avoidable ED visit regardless of condition or disease.

PPV Events are observed or "actual" ED visits that meet the criteria of an ACSC visit as defined by the 3M software. The Observed Rate is the number of PPV events divided by the population. Risk Adjusted Expected Visits are PPV visits adjusted by age, gender and race/ethnicity. The Expected rate is the number of Expected visits divided by the population. Risk Adjusted Expected Rate is the observed PPV rate divided by the expected PPV rate, multiplied by the statewide PPV rate. A lower number is better.

Table 4. Medicaid Beneficiaries with a Respiratory Clinical Risk Grouping Condition

		Medicaid Population	Population with a Diagnosis	Diagnosed Prevalence	% With At least 1 All Cause Admission	% With At least 1 All Cause ED Visit
NYS		5,835,794	558,700	9.6%	35.3%	47.3%
NYC		3,595,868	348,955	9.7%	36.0%	44.9%
<b>UHF Neighbor</b>	hoods					
Queens	Rockaway	52,664	8,148	15.5%	43.8%	44.0%
Manhattan	East Harlem	65,008	9,304	14.3%	40.2%	55.6%
Bronx	Hunts Point/Mott Haven	102,165	14,577	14.3%	35.7%	50.4%
Manhattan	Chelsea/Clinton	33,022	4,432	13.4%	49.6%	51.2%
Manhattan	Upper West Side	31,499	3,860	12.3%	44.0%	48.4%
Bronx	Highbridge/Morrisania	157,071	19,125	12.2%	38.7%	52.1%
Bronx	Crotona/Tremont	158,601	18,698	11.8%	37.5%	53.4%
Manhattan	Central Harlem/Morningside Hgt	80,466	9,465	11.8%	39.9%	59.3%
Staten Island	Stapleton/St. George	46,686	5,435	11.6%	41.3%	48.6%
Brooklyn	Coney Island/Sheepshead Bay	136,160	15,846	11.6%	34.9%	25.3%
Bronx	Pelham/Throgs Neck	139,194	16,181	11.6%	36.4%	47.9%
Bronx	Fordham/Bronx Park	159,182	18,340	11.5%	39.1%	51.8%
Bronx	Kingsbridge/Riverdale	29,957	3,408	11.4%	43.7%	42.7%
Bronx	Northeast Bronx	75,167	8,496	11.3%	44.5%	48.9%
Brooklyn	Downtown/Heights/Slope	58,124	6,507	11.2%	42.1%	48.7%
Brooklyn	Bedford/Stuy/Crown Heights	167,161	18,349	11.0%	41.3%	55.0%
Manhattan	Upper East Side	13,206	1,428	10.8%	49.6%	33.9%
Brooklyn	East New York	117,543	12,412	10.6%	36.8%	53.5%
Staten Island	Port Richmond	28,478	2,926	10.3%	33.9%	55.1%
Brooklyn	Williamsburg/Bushwick	128,474	13,152	10.2%	35.8%	52.3%
Manhattan	Gramercy Park/Murray Hill	9,839	994	10.1%	42.2%	52.0%
Manhattan	Union Sq./Lower Eastside	81,093	7,890	9.7%	33.9%	40.4%
Brooklyn	Canarsie/Flatlands	68,906	6,594	9.6%	39.2%	40.9%
Queens	Ridgewood/Forest Hills	76,645	7,060	9.2%	28.5%	32.7%
Brooklyn	Bensonhurst/Bay Ridge	80,271	7,316	9.1%	29.8%	23.7%
Staten Island	Willowbrook	20,550	1,871	9.1%	33.7%	34.2%
Manhattan	Washington Hgts/Inwood	143,590	12,911	9.0%	31.2%	44.1%
Staten Island	South Beach/Tottenville	31,799	2,827	8.9%	35.7%	37.4%
Manhattan	Lower Manhattan	12,054	1,006	8.3%	38.6%	45.7%
Queens	Jamaica	134,473	10,759	8.0%	34.2%	48.5%
Manhattan	Greenwich Village/Soho	14,273	1,129	7.9%	33.5%	25.2%
Queens	Fresh Meadows	34,868	2,713	7.8%	25.9%	33.7%
Brooklyn	Flatbush/E. Flatbush	135,688	10,306	7.6%	40.7%	47.8%
Queens	Long Island City/Astoria	71,850	5,436	7.6%	31.2%	39.6%
Brooklyn	Sunset Park	99,554	7,460	7.5%	25.5%	31.1%
Queens	Southwest Queens	124,306	8,733	7.0%	27.0%	42.1%
Queens	Flushing/Clearview	116,769	8,003	6.9%	30.6%	28.8%
Brooklyn	Borough Park	195,830	12,978	6.6%	29.9%	27.0%
Queens	West Queens	229,888	15,193	6.6%	26.2%	39.2%
Brooklyn	Greenpoint	49,127	3,114	6.3%	33.0%	39.2%
Queens	Southeast Queens	60,254	3,511	5.8%	33.4%	44.5%
Queens	Bayside/Little Neck	19,922	952	4.8%	25.6%	25.2%

Table 5. Medicaid Beneficiaries with a Cardiovascular Clinical Risk Grouping Condition

	caid Beneficiaries with a Cardio	Medicaid Population	Population with a Diagnosis	Diagnosed Prevalence	% With At least 1 All Cause Admission	% With At least 1 All Cause ED Visit
NYS		5,835,794	1,543,129	26.4%	40.0%	31.3%
NYC		3,595,868	1,085,013	30.2%	40.4%	28.1%
UHF Neighborl	hoods	-,,	, , -			
Brooklyn	Coney Island/Sheepshead Bay	136,160	78,135	57.4%	37.0%	14.4%
Queens	Rockaway	52,664	23,924	45.4%	47.7%	30.1%
Manhattan	Upper East Side	13,206	5,741	43.5%	46.0%	24.2%
Bronx	Kingsbridge/Riverdale	29,957	12,509	41.8%	47.9%	26.7%
Manhattan	Upper West Side	31,499	13,133	41.7%	48.0%	33.2%
Brooklyn	Bensonhurst/Bay Ridge	80,271	31,357	39.1%	32.8%	15.3%
Brooklyn	Canarsie/Flatlands	68,906	26,818	38.9%	43.2%	25.2%
Manhattan	Chelsea/Clinton	33,022	12,615	38.2%	48.2%	39.0%
Queens	Ridgewood/Forest Hills	76,645	27,747	36.2%	35.5%	20.2%
Manhattan	Union Sq./Lower Eastside	81,093	28,702	35.4%	34.2%	22.8%
Brooklyn	Downtown/Heights/Slope	58,124	19,812	34.1%	50.7%	34.6%
Manhattan	Greenwich Village/Soho	14,273	4,788	33.5%	30.8%	15.5%
Manhattan	Washington Hgts/Inwood	143,590	47,415	33.0%	37.4%	28.1%
Bronx	Northeast Bronx	75,167	24,796	33.0%	51.3%	33.1%
Manhattan	East Harlem	65,008	21,434	33.0%	50.2%	40.2%
Staten Island	Willowbrook	20,550	6,763	32.9%	39.2%	22.9%
Manhattan	Lower Manhattan	12,054	3,951	32.8%	34.6%	25.5%
Queens	Flushing/Clearview	116,769	37,374	32.0%	29.0%	16.6%
Staten Island	Stapleton/St. George	46,686	14,414	30.9%	46.4%	34.2%
Queens	Fresh Meadows	34,868	10,718	30.7%	28.7%	19.9%
Queens	Bayside/Little Neck	19,922	5,924	29.7%	24.7%	13.2%
Brooklyn	Borough Park	195,830	57,387	29.3%	34.5%	17.5%
Staten Island	South Beach/Tottenville	31,799	9,293	29.2%	38.0%	25.4%
Queens	Jamaica	134,473	38,881	28.9%	41.2%	30.8%
Queens	Southwest Queens	124,306	35,914	28.9%	35.5%	25.9%
Brooklyn	Bedford/Stuy/Crown Heights	167,161	47,741	28.6%	49.0%	37.7%
Queens	Long Island City/Astoria	71,850	20,511	28.5%	37.5%	26.7%
Manhattan	Gramercy Park/Murray Hill	9,839	2,745	27.9%	42.1%	34.5%
Manhattan	Central Harlem/Morningside Hgt	80,466	22,268	27.7%	46.5%	42.5%
Brooklyn	Flatbush/E. Flatbush	135,688	37,531	27.7%	42.7%	30.5%
Bronx	Pelham/Throgs Neck	139,194	37,536	27.0%	43.1%	33.2%
Brooklyn	East New York	117,543	31,027	26.4%	44.8%	36.4%
Bronx	Highbridge/Morrisania	157,071	40,636	25.9%	44.4%	36.9%
Bronx	Fordham/Bronx Park	159,182	40,823	25.6%	44.8%	35.2%
Queens	Southeast Queens	60,254	15,411	25.6%	37.4%	28.7%
Brooklyn	Williamsburg/Bushwick	128,474	32,841	25.6%	45.0%	37.0%
Bronx	Crotona/Tremont	158,601	40,131	25.3%	44.0%	37.9%
Bronx	Hunts Point/Mott Haven	102,165	24,678	24.2%	44.5%	38.0%
Queens	West Queens	229,888	54,707	23.8%	32.1%	21.3%
Brooklyn	Greenpoint	49,127	10,796	22.0%	40.5%	25.0%
Brooklyn	Sunset Park	99,554	20,214	20.3%	31.7%	21.2%
Staten Island	Port Richmond	28,478	5,303	18.6%	43.2%	40.3%

Table 6. Medicaid Beneficiaries with a Congestive Heart Failure Condition Diagnosis

	cald Beneficiaries with a Conge	Medicaid Population	Population with a Diagnosis	Diagnosed Prevalence (Per 100,000)	% With At least 1 All Cause Admission	% With At least 1 All Cause ED Visit
NYS		5,835,794	90,070	1,543	61.2%	30.2%
NYC		3,595,868	62,821	1,747	61.6%	28.1%
UHF Neighbori	hoods	3,333,000	02,021	1,777	01.070	20.170
Brooklyn	Coney Island/Sheepshead Bay	136,160	6,063	4,453	48.0%	13.4%
Bronx	Kingsbridge/Riverdale	29,957	1,109	3,702	60.7%	23.0%
Manhattan	Upper East Side	13,206	464	3,514	61.9%	17.2%
Queens	Rockaway	52,664	1,795	3,408	65.2%	29.1%
Manhattan	Upper West Side	31,499	941	2,987	64.3%	29.9%
Bronx	Northeast Bronx	75,167	2,033	2,705	67.4%	30.3%
Brooklyn	Canarsie/Flatlands	68,906	1,859	2,698	60.3%	24.3%
Manhattan	Chelsea/Clinton	33,022	832	2,520	69.2%	38.9%
Brooklyn	Downtown/Heights/Slope	58,124	1,333	2,293	68.5%	32.7%
Brooklyn	Bensonhurst/Bay Ridge	80,271	1,829	2,279	51.8%	16.2%
Queens	Ridgewood/Forest Hills	76,645	1,703	2,222	52.1%	20.7%
Manhattan	East Harlem	65,008	1,374	2,114	68.0%	40.5%
Brooklyn	Borough Park	195,830	3,580	1,828	51.3%	17.6%
Staten Island	Willowbrook	20,550	368	1,791	56.3%	20.4%
Brooklyn	Bedford/Stuy/Crown Heights	167,161	2,935	1,756	68.0%	36.4%
Queens	Jamaica	134,473	2,255	1,677	62.4%	30.7%
Brooklyn	Flatbush/E. Flatbush	135,688	2,269	1,672	64.8%	29.9%
Brooklyn	Williamsburg/Bushwick	128,474	2,130	1,658	65.4%	38.2%
Manhattan	Central Harlem/Morningside Hgt	80,466	1,290	1,603	69.5%	43.2%
Bronx	Pelham/Throgs Neck	139,194	2,230	1,602	64.4%	31.4%
Staten Island	Stapleton/St. George	46,686	736	1,576	64.3%	31.4%
Manhattan	Greenwich Village/Soho	14,273	224	1,569	57.1%	16.1%
Manhattan	Washington Hgts/Inwood	143,590	2,245	1,563	64.8%	29.0%
Queens	Bayside/Little Neck	19,922	310	1,556	50.3%	14.8%
Manhattan	Lower Manhattan	12,054	187	1,551	56.1%	30.5%
Manhattan	Union Sq./Lower Eastside	81,093	1,255	1,548	59.3%	28.8%
Manhattan	Gramercy Park/Murray Hill	9,839	152	1,545	63.2%	36.8%
Queens	Fresh Meadows	34,868	534	1,531	52.4%	23.0%
Queens	Southeast Queens	60,254	884	1,467	59.8%	29.8%
Bronx	Fordham/Bronx Park	159,182	2,326	1,461	70.9%	33.5%
Brooklyn	East New York	117,543	1,706	1,451	66.2%	37.0%
Staten Island		31,799	459	1,443	64.9%	24.2%
Bronx	Highbridge/Morrisania	157,071	2,242	1,427	68.6%	37.4%
Queens	Flushing/Clearview	116,769	1,646	1,410	56.7%	22.0%
Bronx	Crotona/Tremont	158,601	2,063	1,301	70.3%	39.3%
Queens	Long Island City/Astoria	71,850	916	1,275	64.1%	28.4%
Brooklyn	Greenpoint	49,127	614	1,250	64.7%	26.1%
Queens	Southwest Queens	124,306	1,533	1,233	62.4%	28.6%
Bronx	Hunts Point/Mott Haven	102,165	1,255	1,228	68.8%	36.2%
Queens	West Queens	229,888	2,049	891	62.3%	23.6%
Brooklyn	Sunset Park	99,554	862	866	56.7%	25.9%
Staten Island	Port Richmond	28,478	231	811	67.1%	38.5%

Table 7. Medicaid Beneficiaries with a Diabetes Clinical Risk Grouping Condition

	cald Beneficiaries with a Diabet	Medicaid Population	Population with a Diagnosis	Diagnosed Prevalence	% With At least 1 All Cause Admission	% With At least 1 All Cause ED Visit
NYS		5,835,794	562,637	9.6%	32.5%	31.2%
NYC		3,595,868	409,227	11.4%	32.3%	28.6%
UHF Neighbor	hoods	-,,	,			
Brooklyn	Coney Island/Sheepshead Bay	136,160	23,603	17.3%	30.0%	15.4%
Queens	Rockaway	52,664	8,424	16.0%	42.0%	29.8%
Manhattan	Upper West Side	31,499	4,461	14.2%	37.9%	33.7%
Brooklyn	Canarsie/Flatlands	68,906	9,754	14.2%	36.0%	24.9%
Manhattan	East Harlem	65,008	8,958	13.8%	40.4%	38.6%
Manhattan	Chelsea/Clinton	33,022	4,420	13.4%	38.3%	37.6%
Bronx	Kingsbridge/Riverdale	29,957	4,001	13.4%	40.7%	28.1%
Bronx	Northeast Bronx	75,167	9,869	13.1%	41.3%	33.6%
Manhattan	Union Sq./Lower Eastside	81,093	10,391	12.8%	27.5%	23.8%
Manhattan	Washington Hgts/Inwood	143,590	18,374	12.8%	29.7%	27.9%
Brooklyn	Downtown/Heights/Slope	58,124	7,416	12.8%	39.7%	34.7%
Queens	Southwest Queens	124,306	15,534	12.5%	23.6%	23.9%
Queens	Jamaica	134,473	16,526	12.3%	28.9%	29.6%
Manhattan	Upper East Side	13,206	1,582	12.0%	40.4%	25.2%
Queens	Ridgewood/Forest Hills	76,645	9,134	11.9%	27.7%	19.7%
Bronx	Pelham/Throgs Neck	139,194	16,221	11.7%	34.0%	33.4%
Brooklyn	Bensonhurst/Bay Ridge	80,271	9,282	11.6%	24.1%	15.4%
Staten Island	Stapleton/St. George	46,686	5,310	11.4%	39.5%	34.6%
Brooklyn	Flatbush/E. Flatbush	135,688	15,416	11.4%	34.4%	30.0%
Staten Island	Willowbrook	20,550	2,319	11.3%	29.9%	21.9%
Brooklyn	Bedford/Stuy/Crown Heights	167,161	18,715	11.2%	40.3%	36.9%
Queens	Fresh Meadows	34,868	3,902	11.2%	21.2%	18.6%
Queens	Flushing/Clearview	116,769	12,964	11.1%	21.4%	15.8%
Queens	Long Island City/Astoria	71,850	7,959	11.1%	27.2%	25.9%
Manhattan	Central Harlem/Morningside Hgt	80,466	8,774	10.9%	36.9%	41.8%
Bronx	Hunts Point/Mott Haven	102,165	11,020	10.8%	35.9%	37.8%
Bronx	Fordham/Bronx Park	159,182	17,130	10.8%	37.3%	35.8%
Bronx	Highbridge/Morrisania	157,071	16,834	10.7%	37.7%	36.8%
Brooklyn	East New York	117,543	12,580	10.7%	35.4%	35.7%
Manhattan	Lower Manhattan	12,054	1,262	10.5%	32.3%	31.1%
Brooklyn	Williamsburg/Bushwick	128,474	13,297	10.3%	35.2%	36.8%
Bronx	Crotona/Tremont	158,601	16,367	10.3%	38.1%	37.8%
Manhattan	Greenwich Village/Soho	14,273	1,438	10.1%	25.3%	16.9%
Queens	Southeast Queens	60,254	6,003	10.0%	25.5%	27.1%
Queens	West Queens	229,888	22,717	9.9%	24.9%	20.6%
Brooklyn	Borough Park	195,830	18,996	9.7%	24.6%	17.8%
Manhattan	Gramercy Park/Murray Hill	9,839	929	9.4%	35.6%	38.0%
Queens	Bayside/Little Neck	19,922	1,795	9.0%	20.9%	13.8%
Staten Island	South Beach/Tottenville	31,799	2,673	8.4%	32.6%	24.7%
Brooklyn	Greenpoint	49,127	3,642	7.4%	29.7%	27.1%
Brooklyn	Sunset Park	99,554	7,054	7.1%	26.5%	21.7%
Staten Island	Port Richmond	28,478	2,009	7.1%	33.4%	39.4%

Table 8. Medicaid Beneficiaries with a Mental Health Clinical Risk Grouping Condition

Manhattan Up Queens Ro Manhattan Up Queens Ro Manhattan Up Manhattan Up Manhattan Ea Bronx Kir Staten Island So Brooklyn Do Staten Island Sta Brooklyn Co Bronx Hu	nelsea/Clinton ramercy Park/Murray Hill oper West Side ockaway ower Manhattan oper East Side ast Harlem ngsbridge/Riverdale outh Beach/Tottenville owntown/Heights/Slope apleton/St. George oney Island/Sheepshead Bay	5,835,794 3,595,868 33,022 9,839 31,499 52,664 12,054 13,206 65,008 29,957 31,799 58,124 46,686	1,328,558 702,585 16,610 3,642 11,028 17,488 3,994 4,158 20,410 9,026 8,714 15,868	22.8% 19.5% 50.3% 37.0% 35.0% 33.2% 33.1% 31.5% 31.4% 30.1% 27.4% 27.3%	Admission 30.9% 32.3% 41.4% 38.9% 36.5% 43.4% 37.1% 37.6% 37.6% 37.5% 30.3%	45.8% 42.3% 49.9% 47.1% 45.1% 40.2% 48.2% 38.3% 52.2% 36.9%
NYC  UHF Neighborhoo  Manhattan Ch  Manhattan Up  Queens Ro  Manhattan Lor  Manhattan Up  Manhattan Up  Manhattan So  Brooklyn Do  Staten Island Staten Isla	nelsea/Clinton ramercy Park/Murray Hill oper West Side ockaway ower Manhattan oper East Side ast Harlem ngsbridge/Riverdale outh Beach/Tottenville owntown/Heights/Slope apleton/St. George oney Island/Sheepshead Bay	3,595,868 33,022 9,839 31,499 52,664 12,054 13,206 65,008 29,957 31,799 58,124 46,686	702,585 16,610 3,642 11,028 17,488 3,994 4,158 20,410 9,026 8,714 15,868	50.3% 37.0% 35.0% 33.2% 33.1% 31.5% 31.4% 30.1% 27.4%	32.3% 41.4% 38.9% 36.5% 43.4% 37.1% 37.6% 37.6% 37.5%	42.3% 49.9% 47.1% 45.1% 40.2% 48.2% 38.3% 52.2% 36.9%
Manhattan Ch Manhattan Gra Manhattan Up Queens Ro Manhattan Lor Manhattan Up Manhattan Ea Bronx Kir Staten Island So Brooklyn Do Staten Island Sta Brooklyn Co Bronx Hu	nelsea/Clinton ramercy Park/Murray Hill oper West Side ockaway ower Manhattan oper East Side ast Harlem ngsbridge/Riverdale outh Beach/Tottenville owntown/Heights/Slope apleton/St. George oney Island/Sheepshead Bay	33,022 9,839 31,499 52,664 12,054 13,206 65,008 29,957 31,799 58,124 46,686	16,610 3,642 11,028 17,488 3,994 4,158 20,410 9,026 8,714 15,868	50.3% 37.0% 35.0% 33.2% 33.1% 31.5% 31.4% 30.1% 27.4%	41.4% 38.9% 36.5% 43.4% 37.1% 37.6% 37.6% 37.5%	49.9% 47.1% 45.1% 40.2% 48.2% 38.3% 52.2% 36.9%
Manhattan Ch Manhattan Gra Manhattan Up Queens Ro Manhattan Lor Manhattan Up Manhattan Ea Bronx Kir Staten Island So Brooklyn Do Staten Island Sta Brooklyn Co Bronx Hu	nelsea/Clinton ramercy Park/Murray Hill oper West Side ockaway ower Manhattan oper East Side ast Harlem ngsbridge/Riverdale outh Beach/Tottenville owntown/Heights/Slope apleton/St. George oney Island/Sheepshead Bay	9,839 31,499 52,664 12,054 13,206 65,008 29,957 31,799 58,124 46,686	3,642 11,028 17,488 3,994 4,158 20,410 9,026 8,714 15,868	37.0% 35.0% 33.2% 33.1% 31.5% 31.4% 30.1% 27.4%	38.9% 36.5% 43.4% 37.1% 37.6% 37.6% 37.5%	47.1% 45.1% 40.2% 48.2% 38.3% 52.2% 36.9%
Manhattan Up Queens Ro Manhattan Lo Manhattan Up Manhattan Ea Bronx Kir Staten Island So Brooklyn Do Staten Island Sta Brooklyn Co Bronx Hu	oper West Side ockaway ower Manhattan oper East Side ast Harlem ngsbridge/Riverdale outh Beach/Tottenville owntown/Heights/Slope apleton/St. George oney Island/Sheepshead Bay	9,839 31,499 52,664 12,054 13,206 65,008 29,957 31,799 58,124 46,686	3,642 11,028 17,488 3,994 4,158 20,410 9,026 8,714 15,868	37.0% 35.0% 33.2% 33.1% 31.5% 31.4% 30.1% 27.4%	36.5% 43.4% 37.1% 37.6% 37.6% 37.5%	47.1% 45.1% 40.2% 48.2% 38.3% 52.2% 36.9%
Manhattan Up Queens Ro Manhattan Lo Manhattan Up Manhattan Ea Bronx Kir Staten Island So Brooklyn Do Staten Island Sta Brooklyn Co Bronx Hu	oper West Side ockaway ower Manhattan oper East Side ast Harlem ngsbridge/Riverdale outh Beach/Tottenville owntown/Heights/Slope apleton/St. George oney Island/Sheepshead Bay	31,499 52,664 12,054 13,206 65,008 29,957 31,799 58,124 46,686	11,028 17,488 3,994 4,158 20,410 9,026 8,714 15,868	35.0% 33.2% 33.1% 31.5% 31.4% 30.1% 27.4%	36.5% 43.4% 37.1% 37.6% 37.6% 37.5%	45.1% 40.2% 48.2% 38.3% 52.2% 36.9%
QueensRoManhattanLoManhattanUpManhattanEaBronxKirStaten IslandSoBrooklynDoStaten IslandStaBrooklynCoBronxHu	ockaway ower Manhattan oper East Side ast Harlem ngsbridge/Riverdale outh Beach/Tottenville owntown/Heights/Slope apleton/St. George oney Island/Sheepshead Bay	52,664 12,054 13,206 65,008 29,957 31,799 58,124 46,686	17,488 3,994 4,158 20,410 9,026 8,714 15,868	33.1% 31.5% 31.4% 30.1% 27.4%	43.4% 37.1% 37.6% 37.6% 37.5%	48.2% 38.3% 52.2% 36.9%
ManhattanLoManhattanUpManhattanEaBronxKirStaten IslandSoBrooklynDoStaten IslandStaten IslandBrooklynCoBronxHu	ower Manhattan oper East Side ast Harlem ngsbridge/Riverdale outh Beach/Tottenville owntown/Heights/Slope apleton/St. George oney Island/Sheepshead Bay	12,054 13,206 65,008 29,957 31,799 58,124 46,686	3,994 4,158 20,410 9,026 8,714 15,868	33.1% 31.5% 31.4% 30.1% 27.4%	37.6% 37.6% 37.5%	48.2% 38.3% 52.2% 36.9%
ManhattanEaBronxKirStaten IslandSoBrooklynDoStaten IslandStaBrooklynCoBronxHu	ast Harlem ngsbridge/Riverdale outh Beach/Tottenville owntown/Heights/Slope apleton/St. George oney Island/Sheepshead Bay	65,008 29,957 31,799 58,124 46,686	20,410 9,026 8,714 15,868	31.4% 30.1% 27.4%	37.6% 37.5%	52.2% 36.9%
ManhattanEaBronxKirStaten IslandSoBrooklynDoStaten IslandStaBrooklynCoBronxHu	ast Harlem ngsbridge/Riverdale outh Beach/Tottenville owntown/Heights/Slope apleton/St. George oney Island/Sheepshead Bay	65,008 29,957 31,799 58,124 46,686	20,410 9,026 8,714 15,868	31.4% 30.1% 27.4%	37.5%	36.9%
Staten IslandSoBrooklynDoStaten IslandStaBrooklynCoBronxHu	outh Beach/Tottenville owntown/Heights/Slope apleton/St. George oney Island/Sheepshead Bay	31,799 58,124 46,686	8,714 15,868	27.4%	37.5%	
Staten IslandSoBrooklynDoStaten IslandStaBrooklynCoBronxHu	outh Beach/Tottenville owntown/Heights/Slope apleton/St. George oney Island/Sheepshead Bay	58,124 46,686	15,868		30.3%	40.007
Staten IslandStateBrooklynCoBronxHu	apleton/St. George oney Island/Sheepshead Bay	58,124 46,686				40.6%
Staten Island State Brooklyn Co	apleton/St. George oney Island/Sheepshead Bay	46,686		21.370	36.9%	46.0%
Brooklyn Co Bronx Hu	oney Island/Sheepshead Bay		12,408	26.6%	39.0%	48.8%
Bronx Hu		136,160	34,703	25.5%	28.2%	24.6%
	unts Point/Mott Haven	102,165	25,701	25.2%	31.7%	48.6%
<b>Manhattan</b> Ce	entral Harlem/Morningside Hgt	80,466	19,986	24.8%	36.7%	53.6%
	reenwich Village/Soho	14,273	3,381	23.7%	38.3%	40.4%
	rotona/Tremont	158,601	36,406	23.0%	34.1%	50.0%
	illowbrook	20,550	4,703	22.9%	29.5%	35.3%
	ordham/Bronx Park	159,182	35,728	22.4%	33.1%	47.9%
	elham/Throgs Neck	139,194	30,833	22.2%	28.9%	43.6%
	ghbridge/Morrisania	157,071	34,754	22.1%	32.9%	49.0%
,	ortheast Bronx	75,167	16,019	21.3%	37.5%	44.3%
<b>Manhattan</b> Un	nion Sq./Lower Eastside	81,093	16,891	20.8%	32.3%	42.9%
	ashington Hgts/Inwood	143,590	29,748	20.7%	28.2%	40.1%
	dgewood/Forest Hills	76,645	15,446	20.2%	25.1%	30.0%
	edford/Stuy/Crown Heights	167,161	32,956	19.7%	37.6%	50.6%
	ort Richmond	28,478	5,577	19.6%	31.8%	51.2%
<b>Brooklyn</b> Ea	ast New York	117,543	22,969	19.5%	33.6%	47.6%
	illiamsburg/Bushwick	128,474	24,881	19.4%	30.3%	48.5%
•	ensonhurst/Bay Ridge	80,271	14,138	17.6%	27.2%	27.8%
	anarsie/Flatlands	68,906	11,728	17.0%	33.0%	35.4%
•	esh Meadows	34,868	5,652	16.2%	24.6%	34.2%
	reenpoint	49,127	7,325	14.9%	27.3%	35.9%
	nmaica	134,473	19,784	14.7%	32.7%	44.2%
	ong Island City/Astoria	71,850	10,432	14.5%	27.9%	39.5%
	orough Park	195,830	26,941	13.8%	24.0%	24.1%
	atbush/E. Flatbush	135,688	17,611	13.0%	36.5%	43.0%
	ushing/Clearview	116,769	14,390	12.3%	29.9%	32.7%
	ayside/Little Neck	19,922	2,400	12.0%	24.9%	27.2%
	outhwest Queens	124,306	14,752	11.9%	25.3%	38.6%
	est Queens	229,888	26,313	11.4%	26.3%	36.2%
	outheast Queens	60,254	6,509	10.8%	37.2%	46.3%
	unset Park	99,554	10,227	10.3%	26.5%	35.9%

Table 9. Medicaid Beneficiaries with a Substance Use Clinical Risk Grouping Condition

		Medicaid Population	Population with a Diagnosis	Diagnosed Prevalence	% With At least 1 All Cause Admission	% With At least 1 All Cause ED Visit
NYS		5,835,794	370,898	6.4%	59.6%	59.9%
NYC		3,595,868	222,198	6.2%	65.0%	58.4%
UHF Neighbor	hoods	, ,	,			
Manhattan	Chelsea/Clinton	33,022	10,401	31.5%	71.6%	59.2%
Manhattan	Upper West Side	31,499	5,374	17.1%	63.9%	58.1%
Manhattan	Gramercy Park/Murray Hill	9,839	1,659	16.9%	69.5%	65.4%
Manhattan	East Harlem	65,008	9,878	15.2%	68.3%	61.2%
Manhattan	Lower Manhattan	12,054	1,603	13.3%	73.8%	66.0%
Manhattan	Central Harlem/Morningside Hgt	80,466	10,093	12.5%	66.2%	63.3%
Bronx	Hunts Point/Mott Haven	102,165	12,551	12.3%	61.5%	57.0%
Brooklyn	Bedford/Stuy/Crown Heights	167,161	16,159	9.7%	65.8%	61.3%
Bronx	Crotona/Tremont	158,601	15,141	9.5%	67.0%	59.2%
Brooklyn	Downtown/Heights/Slope	58,124	5,464	9.4%	68.5%	63.7%
Staten Island	Stapleton/St. George	46,686	4,329	9.3%	70.7%	60.6%
Staten Island	South Beach/Tottenville	31,799	2,948	9.3%	61.3%	57.9%
Bronx	Highbridge/Morrisania	157,071	14,126	9.0%	65.5%	57.5%
Manhattan	Union Sq./Lower Eastside	81,093	6,788	8.4%	69.4%	62.1%
Manhattan	Greenwich Village/Soho	14,273	1,172	8.2%	71.6%	62.6%
Brooklyn	East New York	117,543	8,911	7.6%	64.3%	59.4%
Bronx	Fordham/Bronx Park	159,182	11,575	7.3%	66.3%	60.6%
Brooklyn	Williamsburg/Bushwick	128,474	8,983	7.0%	64.3%	60.6%
Manhattan	Upper East Side	13,206	910	6.9%	61.9%	55.7%
Staten Island	Port Richmond	28,478	1,885	6.6%	64.2%	62.7%
Queens	Rockaway	52,664	3,386	6.4%	62.8%	58.3%
Bronx	Pelham/Throgs Neck	139,194	8,820	6.3%	61.9%	52.2%
Bronx	Northeast Bronx	75,167	4,430	5.9%	66.2%	60.2%
Staten Island	Willowbrook	20,550	1,195	5.8%	62.4%	55.2%
Queens	Jamaica	134,473	7,496	5.6%	59.7%	56.6%
Brooklyn	Greenpoint	49,127	2,588	5.3%	70.4%	57.1%
Bronx	Kingsbridge/Riverdale	29,957	1,497	5.0%	68.1%	58.1%
Brooklyn	Flatbush/E. Flatbush	135,688	6,193	4.6%	65.9%	57.5%
Manhattan	Washington Hgts/Inwood	143,590	6,388	4.4%	65.7%	58.0%
Brooklyn	Coney Island/Sheepshead Bay	136,160	5,393	4.0%	62.1%	52.2%
Brooklyn	Canarsie/Flatlands	68,906	2,428	3.5%	62.9%	52.1%
Queens	Southeast Queens	60,254	2,045	3.4%	68.4%	62.0%
Queens	Fresh Meadows	34,868	1,115	3.2%	71.1%	53.3%
Queens	Ridgewood/Forest Hills	76,645	2,294	3.0%	53.4%	46.2%
Brooklyn	Bensonhurst/Bay Ridge	80,271	2,159	2.7%	56.3%	50.5%
Queens	Long Island City/Astoria	71,850	1,909	2.7%	56.1%	56.6%
Queens	Southwest Queens	124,306	2,488	2.0%	57.6%	53.8%
Brooklyn	Sunset Park	99,554	1,888	1.9%	56.3%	54.0%
Queens	West Queens	229,888	3,664	1.6%	60.0%	47.7%
Brooklyn	Borough Park	195,830	3,005	1.5%	58.4%	52.6%
Queens	Flushing/Clearview	116,769	1,617	1.4%	59.4%	47.6%
Queens	Bayside/Little Neck	19,922	250	1.3%	54.4%	47.6%

Table 10. Medicaid Beneficiaries with a HIV/AIDS Condition Diagnosis

	caid Beneficiaries with a HIV/AIL	Medicaid	Population	Weighted	% With At	% With
		Population	with a	Prevalence	least 1 All	At least
		•	Diagnosis	(Per	Cause	1 All
				100,000)	Admission	Cause
				-		ED Visit
NYS		5,835,794	53,901	924	25.3%	36.4%
NYC		3,595,868	49,984	1,390	25.1%	35.4%
UHF Neighbor						
Manhattan	Chelsea/Clinton	33,022	1,378	4,173	26.1%	35.6%
Manhattan	Gramercy Park/Murray Hill	9,839	290	2,947	29.0%	36.9%
Manhattan	Upper West Side	31,499	900	2,857	31.9%	43.6%
Brooklyn	Bedford/Stuy/Crown Heights	167,161	4,199	2,512	26.8%	41.8%
Manhattan	Central Harlem/Morningside Hgt	80,466	1,902	2,364	27.3%	42.0%
Manhattan	Union Sq./Lower Eastside	81,093	1,902	2,345	19.3%	25.0%
Manhattan	Greenwich Village/Soho	14,273	321	2,249	19.6%	23.4%
Bronx	Hunts Point/Mott Haven	102,165	2,271	2,223	31.8%	43.2%
Manhattan	East Harlem	65,008	1,373	2,112	31.2%	41.4%
Bronx	Crotona/Tremont	158,601	3,292	2,076	32.1%	41.1%
Bronx	Highbridge/Morrisania	157,071	3,255	2,072	33.1%	39.8%
Bronx	Fordham/Bronx Park	159,182	3,111	1,954	27.5%	40.5%
Brooklyn	Flatbush/E. Flatbush	135,688	2,450	1,806	25.9%	37.2%
Bronx	Northeast Bronx	75,167	1,303	1,733	29.2%	42.9%
Brooklyn	Sunset Park	99,554	1,654	1,661	12.0%	9.8%
Brooklyn	East New York	117,543	1,870	1,591	26.7%	41.6%
Manhattan	Upper East Side	13,206	208	1,575	24.5%	30.8%
Bronx	Pelham/Throgs Neck	139,194	2,186	1,570	26.0%	37.9%
Brooklyn	Downtown/Heights/Slope	58,124	833	1,433	26.7%	40.1%
Brooklyn	Williamsburg/Bushwick	128,474	1,840	1,432	24.1%	42.1%
Queens	Rockaway	52,664	658	1,249	27.2%	43.3%
Staten Island	Stapleton/St. George	46,686	573	1,227	31.2%	41.5%
Manhattan	Washington Hgts/Inwood	143,590	1,624	1,131	25.4%	35.5%
Queens	Flushing/Clearview	116,769	1,273	1,090	9.4%	9.6%
Manhattan	Lower Manhattan	12,054	120	996	20.0%	25.8%
Queens	Jamaica	134,473	1,337	994	24.6%	39.3%
Staten Island	Port Richmond	28,478	280	983	27.9%	49.6%
Brooklyn	Canarsie/Flatlands	68,906	595	863	24.0%	32.6%
Bronx	Kingsbridge/Riverdale	29,957	256	855	28.5%	39.8%
Brooklyn	Bensonhurst/Bay Ridge	80,271	576	718	12.5%	9.7%
Queens	West Queens	229,888	1,501	653	13.7%	18.8%
Queens	Fresh Meadows	34,868	220	631	13.2%	16.8%
Queens	Bayside/Little Neck	19,922	125	627	8.8%	8.8%
Brooklyn	Borough Park	195,830	1,221	623	12.4%	15.8%
Queens	Southeast Queens	60,254	366	607	23.2%	37.7%
Queens	Ridgewood/Forest Hills	76,645	462	603	17.5%	29.4%
Brooklyn	Coney Island/Sheepshead Bay	136,160	798	586	17.2%	24.8%
Queens	Long Island City/Astoria	71,850	395	550	20.8%	30.6%
Queens	Southwest Queens	124,306	647	520	17.9%	34.9%
Staten Island	Willowbrook	20,550	98	477	26.5%	37.8%
Brooklyn	Greenpoint	49,127	227	462	24.2%	33.5%
Staten Island	South Beach/Tottenville ate DOH Office of Quality and Patient Safety Burea	31,799	94	296	21.3%	33.0%

**Table 11. Maternal and Child Health Indicators** 

		% Low Birth Weight	% Preterm Birth	% Medicaid or Self Pay Payer	% Late or No Prenatal Care	Teen Birth per 1000	Infant Death per 1000	Neonatal Death per 1000
NYS		8.1%	11.1%	50.0%	5.5%	24.4	4.8	3.3
NYC		8.5%	11.3%	59.5%	7.0%	25.3	4.4	2.9
UHF Neighbor	hoods							
Brooklyn	Bedford/Stuy/Crown Heights	11.7%	14.7%	69.5%	8.6%	31.7	6.4	3.7
Manhattan	Central Harlem/Morningside Hgt	11.3%	14.1%	62.2%	9.8%	30.4	8.0	5.4
Queens	Jamaica	11.3%	13.7%	54.0%	9.1%	27.4	7.5	4.8
Brooklyn	Canarsie/Flatlands	10.7%	14.8%	55.9%	8.3%	19.6	6.1	4.0
Brooklyn	Flatbush/E. Flatbush	10.6%	14.4%	69.2%	9.8%	21.5	4.9	3.3
Manhattan	East Harlem	10.4%	13.1%	72.5%	9.1%	40.9	4.9	3.8
Brooklyn	East New York	10.4%	14.7%	72.3%	9.0%	40.9	7.1	4.3
Queens	Southeast Queens	10.4%	13.0%	43.2%	7.1%	13.8	6.5	5.4
Bronx	Northeast Bronx	10.3%	12.4%	64.2%	12.9%	29.2	5.4	3.6
Bronx	Highbridge/Morrisania	9.8%	12.4%	82.2%	11.4%	45.6	5.5	3.2
Bronx	Hunts Point/Mott Haven	9.6%	12.7%	84.9%	11.3%	47.4	7.1	3.9
Queens	Southwest Queens	9.6%	11.8%	43.5%	6.3%	20.0	3.7	2.1
Bronx	Fordham/Bronx Park	9.5%	12.1%	80.5%	10.2%	36.8	4.8	3.3
Bronx	Pelham/Throgs Neck	9.3%	11.8%	66.1%	10.6%	29.4	3.9	2.5
Bronx	Crotona/Tremont	9.3%	12.3%	83.1%	11.3%	45.9	6.4	4.6
Staten Island	Port Richmond	8.9%	13.5%	62.3%	4.1%	36.4	6.0	2.9
Manhattan	Upper West Side	8.7%	10.1%	12.3%	3.0%	8.6	2.2	1.5
Manhattan	Chelsea/Clinton	8.6%	10.1%	18.0%	4.1%	14.3	4.2	2.5
Manhattan	Gramercy Park/Murray Hill	8.5%	10.0%	6.5%	2.9%	3.9	3.0	2.0
Queens	Rockaway	8.4%	11.6%	56.4%	9.4%	32.4	6.1	4.0
Staten Island	Stapleton/St. George	8.2%	11.4%	54.1%	4.5%	21.2	6.5	5.7
Brooklyn	Coney Island/Sheepshead Bay	8.0%	11.1%	62.2%	5.8%	23.6	4.1	2.2
Manhattan	Upper East Side	8.0%	8.7%	6.2%	2.7%	4.6	1.5	1.2
Manhattan	Washington Hgts/Inwood	7.9%	11.0%	69.6%	7.4%	33.5	4.1	2.0
Staten Island	Willowbrook	7.9%	10.3%	33.8%	2.5%	9.1	3.9	2.8
Manhattan	Lower Manhattan	7.8%	9.8%	11.7%	3.1%	3.4	0.7	0.7
Brooklyn	Williamsburg/Bushwick	7.8%	11.7%	80.2%	7.3%	37.5	5.5	3.3
Queens	Long Island City/Astoria	7.7%	10.6%	50.6%	10.9%	18.0	3.7	2.3
Bronx	Kingsbridge/Riverdale	7.7%	10.2%	43.1%	5.3%	17.5	3.5	3.2
Manhattan	Union Sq./Lower Eastside	7.5%	10.2%	54.1%	4.3%	17.9	2.1	1.1
Staten Island	South Beach/Tottenville	7.4%	10.4%	23.8%	2.1%	4.5	4.0	3.4
Manhattan	Greenwich Village/Soho	7.4%	8.3%	15.5%	1.7%	2.1	1.1	1.1
Brooklyn	Bensonhurst/Bay Ridge	6.9%	10.6%	55.7%	5.2%	15.2	4.5	2.7
Queens	Ridgewood/Forest Hills	6.9%	9.3%	44.9%	5.1%	15.4	3.3	2.6
Queens	Fresh Meadows	6.8%	8.7%	42.0%	3.9%	9.6	2.9	1.6
Brooklyn	Downtown/Heights/Slope	6.8%	9.0%	28.8%	2.6%	18.6	2.8	1.8
Queens	West Queens	6.8%	10.8%	78.1%	8.9%	33.3	4.3	3.0
Queens	Bayside/Little Neck	6.7%	8.7%	27.5%	2.6%	4.1	2.0	2.0
Brooklyn		6.2%	8.6%	72.5%	3.5%		2.3	
Queens	Borough Park	6.2%	8.4%	61.3%	5.2%	20.1	2.8	1.4
Brooklyn	Flushing/Clearview Sunset Park	5.8%	8.5%			10.1	2.0	1.9
Brooklyn	Greenpoint	5.4%	8.2%	90.0% 62.1%	4.0% 3.4%	37.5	2.1	1.7 1.8
	012 New York State Vital Statistics					16.6		

Source: 2010-2012 New York State Vital Statistics County/ZIP Code Perinatal Data Profile as of March, 2014, accessed December, 6 2014, http://www.health.ny.gov/statistics/chac/perinatal/index.htm.

<sup>\*</sup> Preterm Births —prior to 37 weeks of gestation; Low Birth Weight— weight between 100-2499 grams; Late or No Prenatal care—initiated during the third trimester of pregnancy or not at all; Teen Birth — Births to females ages 15-19; Infant Deaths—occurred at less than twelve months of age; Neonatal Deaths—occurred at less than 28 days of age. Total Births are over three year time period.

### Appendix 3. Evaluation of 2013 Implementation Plan

Significant Health Need Identified in 2013 CHNA	Planned Activities Listed in the 2013 Implementation Strategy	Was the Activity Imple- mented? (Yes/No)	Result or Impact	Supporting Data and Data Sources
Diabetes	Increase "Kept Appointment Rates and Implement a Weight-Based Insulin Protocol through Diabetes Registry	Yes	Goal: By monitor	<u>n:</u> Diabetes patients. ing important vital signs (hbA1c, blood pressure levels) and keep
Diabetes	Improve Diabetes Management through Diabetes Clinic Sessions	Yes		ent appointments. Providers are item item item item item item item ite
Diabetes	Provide Patients with Assistance in Adjusting Insulin Levels through Insulin Titration Clinic	Yes		pro-actively schedule d educational interventions when
Diabetes	Improve Inpatient Management of Diabetes through Inpatient Glycemic Committee	Yes	needed. Plan: By having complaint with the attendance rates minimalize the no Outcome: NCB's their treatment re	patients who are healthier and eir treatment regiments, should also improve and eed for chronic care. spatients who are compliant with egiments and have acceptable low close to 70% exceeding the
Obesity	Utilize Evidenced-Based Approaches to Weight Management through Twice Weekly Clinical Weight Management Program Sessions	Yes	(≥85th percentile Goal: Promoting weight managem and increased pl Plan: The FWMF pediatricians, on and a fitness trainutritional, psych	n: overweight and obese children BMI) and their families. general health and long-term lent through healthy eating habits hysical activity.  I includes a team of two e nutritionist, one social worker, ner who integrates medical, losocial, and physical activity eight loss and weight
Cardiovascular Disease	Provide Education on Nutritional and Lifestyle Factor Affecting Blood Pressure through the Hypertension Clinic	Yes	hypertension.  Goal: Reduce ris high blood press Plan: Through in education medic understand risk f pressure. Throu making, we are a their condition wi take responsibilit  Dutcome: Using sin our diabetes regi managed to cont bring them to an	n: Patients with uncontrolled  k factors for those suffering from ure. tervention, self-testing and al personal help patients actors affecting their blood gh shared healthcare decision able to help patients understand th the hopes they can one day by in keeping a healthy lifestyle.  nilar monitoring mechanisms as istry, 63% of our patients have acceptable level. We are planning that to 70% in the coming years.
Cardiovascular Disease	Reduce Fragmented Care Delivery During Transitions from One Level of Care to Another through Project RED (Re-Engineered Discharge)	Yes	Failure and those infarction.  Goal: Through retransitions in carengagement and and ensure patie appointments.  Plan: Patients reblood pressure in for bi-weekly visitheir blood pressimprovement.  Outcome: Progra Asthma and Diat	n: Patients with Congestive Heart e recovering from acute myocardial educing fragmented care during e, we hope to improve patient I education, reduce readmissions ents attend their follow-up eferred to the program receive a machine & log book and scheduled ts with the Team RN to monitor ure & discuss strategies for am has expanded to COPD, betes. NCB's Adjusted readmission conditions decreased from 9.4% in 2014.
Behavioral Health & Substance	Treat Pediatric, Adult and Geriatric Patients through Psychiatric Emergency Services (PES)• Provide Short Term, Acute Intensive Day Treatment	Yes	Target Population	n: the PHP treats patients from periatric age who present with

Significant Health Need Identified in 2013 CHNA	Planned Activities Listed in the 2013 Implementation Strategy	Was the Activity Imple- mented? (Yes/No)	Result or Impact	Supporting Data and Data Sources
Abuse Behavioral	Services to Adults Over the Age of 18 through Partial Hospitalization Program (PHP)  Provide Group Activities/Therapies through	Yes	associated disord	ychotic disorders, substance lers, and/or organic mental cute behavioral complications.
Health & Substance Abuse	Therapeutic Activities Services		Goal: The partial alternative to inpawith acute psychiserve as a transit Treatment is shor of the acute psycl	hospital program serves as an tient hospitalization for patients atric symptoms, and can also ion after inpatient hospitalization. t-term and focused on resolution hiatric crisis. Program staff ment with families and community
			For those who are sensitive and taild Geriatric Psych u exclusively to pro services for the e based services so community can are	an alternative to hospitalization. hospitalize, we offer culturally bred services. For example, the nit is the first in the Bronx viding specialized mental health iderly. NCB also offers community uch as ACT to insure that the void inpatient services and receive a they need at home 24 hours a
				ychiatric program treated has , 4,000 ED Visits and 16,000 in FY15.
Asthma	Coordinate Care Across the Clinical Continuum to Accommodate Children and their Lifestyles through the Pediatric Asthma Program	Yes	Target Populatio allergies.	n: Children with asthma and
Asthma	Develop Individualized Care Plan to Manage Symptoms and Reduce Triggers through Adult Asthma Program	-	education and m	ritten asthma action plans, family edication. We plan to reduce the so asthmatic episodes, attacks s are rare.
			week), in addition coordination between will ensure that countries the early signs of and how to make friendly. By proveach visit we car individual. Asthm	d timely appointments (5 days a not oeasy prescription renewal and ween parents and educators we hildren and their caretakers know frasthma, what triggers asthmate your environment asthmatiding asthma education during notation at treatment plan to each a action plans which are electronic patient record of our
			MetroPlus insure	ric hospitalization rates among depatients (NYC H+H's health re fallen incrementally from 2.07% in 2014.
Infectious Disease (HIV/AIDS, STDs, Hepatitis)	Provide HIV Counseling and Testing through Designated AIDS Center (DAC) Services	Yes	infection or at-ris Goal: providing of site to all HIV/AII Plan: co-located including dental, work case manage and coordinate of Outcome: between	comprehensive model of care on
Infectious Disease (HIV/AIDS, STDs,	Redesign HIV Counseling and Testing through the Behavioral Intervention-Rapid HIV Testing Education & Follow-Up (B.R.I.E.F) Model	Yes	Target Populatio some of the high	n: The Bronx unfortunately has est STD/HIV transmission rates in s testing, modeled after the Project

Significant Health Need Identified in 2013 CHNA	Planned Activities Listed in the 2013 Implementation Strategy	Was the Activity Imple- mented? (Yes/No)	Result or Impact	Supporting Data and Data Sources
Hepatitis Infectious Disease (HIV/AIDS, STDs, Hepatitis	Adapt B.R.I.E.F Model for Hospital's Community Pharmacy Testing Initiative		rapid tests patier by grant funding the community at Goal: Provide caservices at our faplan: By testing pengage patients who are tested pervices they need	patients, care providers are able to about at-risk behaviors and those ositive can be matched to the ed. last year, over 10,000 people
Infectious Disease (HIV/AIDS, STDs, Hepatitis	Reduce Substance Abuse and HIV/AIDS Transmission through Ryan White Harm Reduction Program	Yes	free group and in positive individual Goal: To prevent infected with HIV Plan: Our profes individual's life, h social, psycholog function. Workin we are able to m assist with their r include compreh sessions, overdo sobriety groups,	n: The Ryan White program offers dividual counseling for HIV als who have a desire to get sober. substance abuse among those aids. sionals work to enhance an iolistically striving to improve pical and interpersonal gunder a harm reduction model, eet clients where they are, to ecovery. We provide services that ensive assessment, individual se prevention groups, creative stress management groups, STD h care management.

#### **Appendix 4. Community Resources**

Appendix 4 is a listing of health and social services available to low-income, uninsured, and underinsured individuals in the neighborhoods included in the primary service area of NYC Health + Hospitals, sorted by borough and neighborhood. Organization services are in the following categories: Dental, Vision, Adult Day Health, Health center, Insurance enrollment, Home Health, Hospital, Nursing Home, Prescription Drug, Immigration Support, Mental Health-Inpatient, Mental Health-Ambulatory, Substance Use, Social Services, Financial Assistance, and Wellness/Prevention.

Source: Health Information Tool for Empowerment (HITE), a program of the not-for-profit Foundation affiliate of the Greater New York Hospital Association (GNYHA). <a href="http://www.hitesite.org/Default.aspx">http://www.hitesite.org/Default.aspx</a>. Accessed 3/11/2016.

Organization	Address	Dental	Vision	Adult Day	Health center	Insurance	Home Health	Hospital	Nursing Home	Prescription drug	Immigration	Mental Health-IP	Mental Health-OP	Substance Use	Social Services	Financial	Wellness/
Bronx: Fordham- Bronx Park																	
AHRC - Article 16 Clinic (Bronx)	2488 Grand Concourse, 3rd Floor Room 337, Bronx, NY 10458												Υ		Υ	$\Box$	_
AHRC - Bronx Community Rehabilitation and Training Center	3600 Jerome Avenue, 1st Floor, Bronx, NY 10467														Υ	7	
AHRC - Bronx Early Childhood Direction Center	2488 Grand Concourse, Room 303, Bronx, NY 10458														Υ		
AHRC - Family Reimbursement: The Francesca Nicosia Fund	2488 Grand Concourse, Room 404, Bronx, NY 10458														Υ	Υ	
Astor Child Guidance Services - Tilden OPC Bainbridge Nursing and Rehabilitation Center, LLC	750 Tilden Street, Bronx, NY 10467 3518 Bainbridge Avenue, Bronx, NY 10467			Y					Υ				Υ		=	#	
Bedford Park Senior Center	243 East 204th Street, Bronx, NY 10458			I					1						Υ	-+	
BOOM!Health - Main Office	540 East Fordham Road, Bronx, NY 10458														Y	$\dashv$	Υ
Bronx Jewish Community Council	2930 Wallace Avenue, Bronx, NY 10467						Υ				Υ				Υ	Υ	
Bronx Park Rehabilitation & Nursing Center	3845 Carpenter Avenue, Bronx, NY 10467								Υ								
Bronx SBDC - Lehman College Campus	250 Bedford Park Boulevard, Bronx, NY 10468					Υ										Υ	
Bronx Vet Center	2471 Morris Ave, Suite 1A, Bronx, NY 10468												Υ		Υ		
Bronx Women's Business Resource Center	2488 Grand Concourse, Suite 321-B, Bronx, NY 10458															Υ	
BronxCare - Autism Treatment and Advocacy Center	2432 Grand Concourse, Bronx, NY 10468	Υ			Υ										$\dashv$	$\dashv$	Υ
BronxCare - Poe Medical and Dental Center	2432 Grand Concourse, Bronx, NY 10458	Y			Y	Υ											Y
Bronxwood Home for the Aged	799 East Gun Hill Road, Bronx, NY 10467						Υ		Υ						Υ	耳	
BronxWorks - Bedford Park Center	2925 Grand Concourse, (entrance on 199th Street), Bronx, NY 10468														Υ		
CenterLight Health System - Home Health Care Training Program - Bronx	2275 Olinville Avenue, Lower Level, Bronx, NY 10467														Υ		
CenterLight Health System - Skilled Nursing	612 Allerton Avenue, Bronx, NY 10467						Υ		Υ								
Cerebral Palsy Associations of New York State -	2432 Grand Concourse, Bronx, NY 10467				Υ								Υ		Υ		
Article 16 Clinic - Bronx Comprehensive Care Center Children's Hospital at Montefiore - Adolescent AIDS	3514 Wayne Avenue, Bronx, NY 10467				Υ										Υ	+	Υ
Program  Council of Belmont Organizations (COBO)	630 East 187th Street, Bronx, NY 10458														Υ	$\dashv$	
Creston Avenue Baptist Church - Food Pantry and Soup Kitchen	114 East 188th Street, Bronx, NY 10468														Y	Υ	_
Davidson Pediatric Center - Comprehensive Pediatrics Care, PC	2400 Davidson Avenue, Bronx, NY 10468				Υ											1	
Fordham Bedford Community Services	2715 Bainbridge Avenue, Bronx, NY 10458										Υ				Υ	#	
Fordham-Tremont CMHC - Community Recovering Services	2021 Grand Concourse, 6th Floor, Bronx, NY 10458												Y				
Fordham-Tremont CMHC - Rev. David Casella Children's Services (DCCS)	260 East 188th Street, 5th Floor, Bronx, NY 10458												Υ		Y	$\perp$	
Good Shepherd Services - Beacon MS 45 Counseling Prevention Program/Family Empowerment Program	685 East 187th Street, 2nd Floor, Bronx, NY 10458														Υ	$\perp$	
Good Shepherd Services - Community Center Beacon at MS 45	2502 Lorillard Place, Bronx, NY 10458														Υ	$\perp$	
Goodwill Industries - Family Reimbursement Program	2432 Grand Concourse, 2nd Floor, Bronx, NY 10458														Υ		17
Healthy Families Morris Heights at Morris Heights Health Center	2306 Walton Avenue and 183rd, Health Connections, Bronx, NY 10468					Υ											Υ
James J. Peters VA Medical Center - Outpatient Services	130 West Kingsbridge Road, Bronx, NY 10468				Υ							Υ	Υ	Υ	Υ		
James J. Peters VA Medical Center  JASA - Geriatric Mental Health Outreach Service	130 West Kingsbridge Road, Bronx, NY 10468  1 Fordham Plaza, Suite 908, Bronx, NY 10458						Υ	Υ	Υ				Υ		Y	$\dashv$	Υ
JBFCS - Genesis	PO Box 45, Bronx, NY 10468														Υ		
JBFCS - Ittleson Holland Avenue Community Residence	2215 Holland Avenue, Bronx, NY 10467														Υ		
JBFCS - Pelham Family Center	2250 Holland Avenue, Bronx, NY 10467														Υ	二	
JBFCS - Personalized Recovery Oriented Services (PROS) Possibilities - Bronx	3600 Jerome Avenue, The Harry & Jeanette Weinberg Mental Health Center, Bronx, NY 10467												Y				
JBFCS - The Harry Blumenfeld Pelham Counseling Center	750 Astor Avenue, 2nd Floor, Bronx, NY 10467												Υ		Υ	1	
JBFCS - The Honorable Caroline K. Simon Counseling Center - Bronx	3600 Jerome Avenue, The Harry & Jeanette Weinberg Mental Health Center, Bronx, NY												Υ	Υ		1	_
_	10467																
JBFCS - White Plains Road Service - CR/SRO	3735 White Plains Road, Bronx, NY 10467	$\vdash$					.,		.,						Υ	$\dashv$	
Jewish Home Lifecare - Bronx Division	100 West Kingsbridge Road, Harry and Jeanette Weinberg Campus, Bronx, NY 10468			Υ			Υ		Υ						Υ		
Kingsbridge Heights Community Center - Changing Futures - Fordham Annex	538 East Fordham Road, Bronx, NY 10458														Υ	$\dashv$	
Madison Square Boys and Girls Club - Columbus Clubhouse	543 East 189th Street, Bronx, NY 10458														Υ	$\top$	
Mekong NYC	2471 University Avenue, Bronx, NY 10468	$\dagger$				Υ					Υ				Υ	$\dashv$	
Mental Health Association - Supported Housing Program	2488 Grand Concourse, Suite 403, Bronx, NY 10458														Y	T	
Mind-Builders Creative Arts Center	3415 Olinville Avenue, Bronx, NY 10467														Υ	二十	Υ
Montefiore Medical Center - AIDS Center	3444 Kossuth Avenue, 3rd Floor, Bronx, NY				Υ	Υ									Υ		

Organization	Address	Dental	Vision	Adult Day	Health center	Insurance	Home Health	Hospital	Nursing Home	Prescription drug	Immigration	Mental Health-IP	Mental Health-OP	Substance Use	Social Services	Financial	Wellness/
Montefiore Medical Center - Center for Positive	10467 3444 Kossuth Avenue, Family Care Center				Υ								Υ		Υ	$\exists$	Υ
Living Montefiore Medical Center - Child Advocacy Center	Building, 3rd Floor, Bronx, NY 10467 3314 Steuben Avenue, Bronx, NY 10467 111 East 210th Street, Bronx, NY 10467				Υ	Υ										$\Rightarrow$	Υ
Montefiore Medical Center - Community Health  Montefiore Medical Center - Department of Child Outpatient Psychiatry	3340 Bainbridge Avenue, Bronx, NY 10467												Υ				<u> </u>
Montefiore Medical Center - Department of Dentistry - Centennial II Site	3332 Rochambeau Avenue, Bronx, NY 10467	Υ															
Montefiore Medical Center - Department of Dentistry - Schiff Pavillion	3444 Kossuth Avenue, First Floor, Bronx, NY 10467	Υ															
Montefiore Medical Center - Family Learning Place Montefiore Medical Center - Greene Medical Arts	3415 Bainbridge Avenue, Bronx, NY 10467 3400 Bainbridge Avenue, Eighth Floor, Bronx,				Υ	Υ									Υ	$\blacksquare$	Υ
Pavilion  Montefiore Medical Center - Medical Group University	NY 10467 105 W 188th Street, Bronx, NY 10468				Υ	Υ									Υ	$\dashv$	Υ
Avenue Family Practice  Montefiore Medical Center - Moses Campus	111 East 210th Street, Bronx, NY 10467							Υ									Υ
Montefiore Medical Center - Narcolepsy Institute  Montefiore Medical Center - Oval Center	111 East 210th Street, New York, NY 10467 3230 Bainbridge Avenue, Bronx, NY 10467				Υ										Y		Υ
Montefiore Medical Center - Substance Abuse Treatment Program Unit I	3550 Jerome Avenue, Bronx, NY 10467													Υ			
Montefiore Medical Center - WIC Program - Fordham Plaza	1 Fordham Plaza, 5th Floor, Bronx, NY 10458															Y	Υ
Montefiore Medical Group - Family Care Center  Montefiore Medical Group - Family Health Center	3444 Kossuth Avenue, Bronx, NY 10467 1 Fordham Plaza, 5th Floor, Bronx, NY 10458				Y	Y											Y
Montefiore Medical Group - Grand Concourse Site  Mosholu Montefiore Community Center - College	2532 Grand Concourse, Bronx, NY 10458 3512 DeKalb Avenue, Basement, Bronx, NY				Υ	Υ									Υ	$\dashv$	Υ
Bound Program  Mosholu Montefiore Community Center - Edenwald	10467 1150 E 229th Street, Bronx, NY 10467														Υ		
Center  Mosholu Montefiore Community Center - Main Office  Mosholu Montefiore Community Center - Senior	3450 DeKalb Avenue, Bronx, NY 10467 3450 Dekalb Avenue, Bronx, NY 10467										Υ				Y	$\dashv$	
Services  Mosholu Parkway Nursing and Rehabilitation Center, LLC	3356 Perry Avenue, Bronx, NY 10467								Υ								
Mount Carmel Center for Senior Citizens  New York Center for Infants and Toddlers - Bronx	2405 Southern Boulevard, Bronx, NY 10458 2336 Andrews Ave, 2nd Floor, Bronx, NY														Y	4	_
New York State Division of Human Rights - Bronx	10468  One Fordham Plaza, 4th Floor, Bronx, NY														Y		
North Central Bronx Hospital - Adult Primary Care	10458 3424 Kossuth Avenue, 3rd floor, Bronx, NY				Υ											_	
Clinic North Central Bronx Hospital - Partial Hospitalization	10467 3424 Kossuth Ave, Unit 11A, Bronx, NY 10467												Υ			_	
Program  North Central Bronx Hospital - Pediatric Clinic	3424 Kossuth Avenue, 4th Floor, Bronx, NY 10467				Υ												Υ
North Central Bronx Hospital - Psychiatric Emergency Services	3424 Kossuth Avenue, Room 1D-01, Bronx, NY 10467												Υ				
North Central Bronx Hospital - Special Care Unit North Central Bronx Hospital - WIC Program	3424 Kossuth Avenue, 10-A, Bronx, NY 10467 3424 Kossuth Avenue, 3rd Floor, Room 3G-06,				Υ										Υ	Υ	Y
North Central Bronx Hospital	Bronx, NY 10467  3424 Kossuth Avenue, Bronx, NY 10467							Υ									_
Our Lady of Refuge - Food Pantry	290 East 196th Street, Bronx, NY 10458														Υ		
Paradise Transitional Housing Program  Parkchester Enhancement Program for Seniors	2395 Grand Concourse, Bronx, NY 10468 1525 Unionport Road, Apartment #ME, Bronx,														Y	$\dashv$	_
Part of the Solution (P.O.T.S.)	NY 10467 2759 Webster Ave., Bronx, NY 10458					Υ									Υ		
Pentecostal Care Community Outreach	621 East 216th Street, Bronx, NY 10467					-									Y	Y	
Presbyterian Senior Services (PSS) - Parkside Neighborhood Center	644 Adee Avenue, Bronx, NY 10467														Υ		
Puerto Rican Family Institute - Intermediate Care Facility III	194 West 180th Street, Bronx, NY 10467														Υ		
Regional Aid for Interim Needs (RAIN) - Boston Road Senior Center	2424 Boston Road, Bronx, NY 10467														Y		
Regional Aid for Interim Needs (RAIN) - Gunhill Senior Center Regional Aid for Interim Needs (RAIN) - Multi-	3377 White Plains Road, Bronx, NY 10467														Y	Y	
Services for Seniors	3377 White Plains Road, Bronx, NY 10467															<u>'</u>	
Saint James Recreation Center St. Rita's Center for Immigrant and Refugee Services	2530 Jerome Avenue, Bronx, NY 10468 2342 Andrews Avenue, Bronx, NY 10468										Υ				Y		Υ
SUNY North Bronx Career Counseling & Outreach Center	2901 White Plains Road, Bronx, NY 10467														Υ	$\dashv$	
The Children's Hospital at Montefiore - Endocrinology Department	3415 Bainbridge Avenue, Bronx, NY 10467				Υ											$\exists$	
The Children's Hospital at Montefiore The Institutes of Applied Human Dynamics - Bronx	111 E 210th St., Bronx, NY 10467 3625 Banbridge Avenue, Bronx, NY 10467							Υ							Υ	4	
Residential Services															•		

		Dental	Vision	Adult Day	Health center	nsurance ".	Home Health	Hospital	Vursing Home	Prescription drug	Immigration	Jental Health-IP	Vental Health-OP	Substance Use	Social Services	nancial	Wellness/
Organization Thorpe Family Residence & Community Services -	Address 406 East 184th Street, Bronx, NY 10458	Ď	Ϋ́	¥:	Ĭ	su/	Ĭ	Ĭ	ž	P	u/	We	Me	1S	Ϋ́	ij,	Šċ
Park Avenue Thorpe	400 Last 104til Street, Blottx, 141 10450														'		
Tolentine Zeiser Community Life Center - Sammon Build Center	2294-96 Grand Avenue, Bronx, NY 10468														Υ		
Tolentine-Zeiser Community Life Center	2345 University Avenue, Bronx, NY 10468														Υ		
Tri Center - Bronx	2488 Grand Concourse, 4th Floor, Bronx, NY 10458												Υ	Υ			
Union Community Health Center - Fordham Plaza	470 East Fordham Road, Bronx, NY 10458	ļ.,	Υ		Υ												
Union Community Health Center - Main Facility United Cerebral Palsy of NYC - Day Habilitation	260 East 188th Street, Bronx, NY 10458 2432 Grand Concourse, 3rd Floor, Bronx, NY	Υ	Υ		Υ								Υ		Y	Υ	Υ
Services - Bronx	10458																
United Cerebral Palsy of NYC - Transitional Opportunities Program (TOP) Day Habilitation	24-32 Grand Concourse, 3rd Floor, Bronx, NY 10468												Υ		Υ		
University Nursing Home, LLC	2505 Grand Avenue, Bronx, NY 10468								Υ								
Wayne Center for Nursing and Rehabilitation, LLC	3530 Wayne Avenue, Bronx, NY 10467								Υ								
Workforce1 Career Center - Bronx	400 East Fordham Road, Entrance on Webster Ave, Bronx, NY 10458														Υ		
YAI - New York League for Early Learning - Harry H.	2465 Bathgate Avenue, Bronx, NY 10458														Υ		
Gordon Preschool & Early Intervention Center  Highbridge- Morrisania		<u> </u>															
163rd Street Improvement Council	490 East 167th Street, Bronx, NY 10456														Υ		
Albert Einstein College of Medicine - Substance	260 East 161st Street, T Level, Bronx, NY													Υ		T	Υ
Abuse DivCentral Intake/Melrose Ontrack Clinic Argus Career Training Institute (ACT I)	10451 760 East 160th Street, 3rd Floor, Bronx, NY														Υ	$\dashv$	$\dashv$
	10456	1												,,	`,		
Argus Community - ACCESS I & II  Argus Community - Elizabeth L. Sturz Center	760 East 160th Street, Bronx, NY 10456 760 East 160th Street, Bronx, NY 10456												Υ	Y	Y	<del></del>	Υ
Argus Community - Harbor House II	760 East 160th Street, Bronx, NY 10456												I	Y	1		1
Ariya. Inc.	69 East 167th Street, Bronx, NY 10452													-	Υ		_
Arturo Schomberg Senior Center	1315 Franklin Avenue, Bronx, NY 10456														Υ		
Astor Child Guidance Services - Highbridge Clinic	1419 Shakespeare Avenue, Bronx, NY 10452												Υ				
BASICS - Adolescent and Adult Outpatient Program	488 East 164th Street, Bronx, NY 10456													Υ			
Boom!Health - Harm Reduction	226 East 144th Street, Bronx, NY 10451														Υ		Υ
Brightpoint Health - Bronx Adult Day Health Care Program	1545 Inwood Avenue, Bronx, NY 10452										.,				Υ		
Bronx Defenders  Bronx District Attorney - Crime Victims Assistance	360 East 161st Street, Bronx, NY 10451 198 East 161st Street, 5th floor, Bronx, NY	-									Y				Υ	Υ	
Unit	10451										Y			.,	.,	$\Box$	
Bronx SCAN (Supportive Children's Advocacy Network)	1377 Jerome Avenue, Bronx, NY 10452													Υ	Υ		
BronxCare - Child and Adolescent Inpatient Service	1276 Fulton Avenue, 5th Floor, Bronx, NY 10456											Υ					
BronxCare - Crotona Park Family Practice	1591 Fulton Avenue, Bronx, NY 10456	1			Y	Y					$\vdash$					_	Y
BronxCare - Fulton Family Practice Center	1276 Fulton Avenue, 3rd Floor, Bronx, NY 10456																
BronxCare - Ogden Family Medical & Dental Center	1067 Ogden Avenue, Bronx, NY 10451	Υ			Υ	Υ			``							<b></b> -∔	Υ
BronxCare - Special Care Center BronxCare - WIC Program	1265 Fulton Avenue, Bronx, NY 10456 21 East Mount Eden, Bronx, NY 10452					Υ			Υ						Υ	Υ	Υ
BronxCare Adult Outpatient Center	401 East 167th St., (Wester Avenue), Bronx, NY 10456												Υ		Υ		
BronxCare at Third Avenue	2739-45 Third Avenue, Bronx, NY 10451	Υ	Υ		Υ	Υ											Υ
Bronx-Lebanon Hospital Center - Fulton Division	1276 Fulton Avenue, Bronx, NY 10456					Υ		Υ								킈	
BronxWorks - Community Center at Grand Concourse	1130 Grand Concourse, Bronx, NY 10456					Υ									Υ	Υ	Υ
BronxWorks - Melrose Eviction Prevention Services	1130 Grand Concourse, Bronx, NY 10456														Υ	Υ	
BronxWorks - Townsend Avenue	1477 Townsend Avenue, Bronx, NY 10452	-													Υ	Υ	
City-Pro Group Inc Bronx Claremont Neighborhood Center	329 East 149th St, Bronx, NY 10451 489 East 169th Street, Bronx, NY 10456	1					_							-	Y	$\dashv$	
Community Connections for Youth	369 East 149th Street, 7th Floor, Bronx, NY 10456 10456														Y		_
Concourse Rehabilitation and Nursing Center, Inc.	1072 Grand Concourse, Bronx, NY 10456								Υ							$\dashv$	$\dashv$
Concourse Village Special Adult Senior Center	773 Concourse Village East, #LD, Bronx, NY 10451														Υ		
Daniel Webster Houses Child Health Center	401 East 168th Street, Bronx, NY 10456				Υ											$\dashv$	
Daughters of Jacob Nursing Home	1160 Teller Avenue, Bronx, NY 10456								Υ							二	
Department of Homeless Services - Franklin Women's Shelter	1122 Franklin Avenue, Bronx, NY 10456														Υ		
Dr. Martin Luther King Jr. Health Center	1265 Franklin Avenue, Bronx, NY 10456	Υ	Υ		Υ	Υ							Υ				Υ
Dr. Martin Luther King Jr. Health Center	1265 Franklin Avenue, 3rd floor, Bronx, NY 10456	Υ	Υ		Υ	Υ							Υ				Υ
EAC Network - Treatment Alternatives for Safer Communities (TASC) - Bronx	1030 Grand Concourse, Bronx, NY 10451														Υ		
East Side House Settlement - Head Start/Day Care	414 Morris Avenue, Bronx, NY 10451														Υ		
FEDCAP - Behavioral Health Services	1011 Washington Avenue, Bronx, NY 10456	$\perp$											Υ			$\Box$	$\Box$
Fordham-Tremont CMHC - Fordham-Tremont South	326 East 149th Street, Bronx, NY 10451	1					_						Υ	-	.,		
Fountain House Bronx- Psychosocial Clubhouse Green Chimneys - Transitional Living Program	564 Walton Avenue, Bronx, NY 10451 2417 3rd Ave, Room 606, Bronx, NY 10451	1									$\vdash$				Y	$\dashv$	-
Order Chimings - Hansilional Living Flogram	2711 JIU AVE, NOUIII 000, DIUIIX, INT 10401	1													1		

Organization	Address	Dental	Vision	4dult Day	Health center	nsurance	Home Health	Hospital	Vursing Home	Prescription drug	mmigration	Jental Health-IP	Aental Health-OP	Substance Use	Social Services	Financial	Wellness/
HAC - Day Care Center	1181 Nelson Avenue, Bronx, NY 10452	7	_ >	Α.	1		1		<	Ь	0	_	>	0)	Y	Щ 4	2.0
HAC - Marshall England Early Learning Center, Universal Pre-K and Family Day Care	800 Concourse Village East, Bronx, NY 10451														Υ		
Highbridge Woodycrest Center	936 Woodycrest Avenue, Bronx, NY 10452								Υ						Υ		
Holy Tabernacle Church - Outreach Program Hope Center	3780 Third Avenue, Bronx, NY 10456 1401 University Avenue, Bronx, NY 10452								Υ						Y	Υ	
Hope of Israel Senior Citizen Center	1068 Gerard Avenue, Bronx, NY 10452								Ť						Y	$\dashv$	
Hostos Community College - Allied Health Career	427 Walton Avenue, Bronx, NY 10451														Y	-+	
Pipeline Program	127 Trailer Troile, 2161111, 117 161														·		
Hostos Community College Immigration Center	427 Walton Avenue, T-501, Bronx, NY 10451										Υ						
Institute for Family Health - Urban Horizons Family	50-98 East 168th Street, Bronx, NY 10452				Υ	Υ									Υ		
Health Center Legal Aid Society - Bronx Neighborhood Office	260 East 161st Street, 8th Floor, Bronx, NY														Υ	-	$\dashv$
Legal Aid Society of New York - Bronx Criminal Practice	10451 260 E 161st Street, 8th-10th floor, Bronx, NY 10451														Υ	+	-
Legal Aid Society of New York - Bronx Housing Court Office	1118 Grand Concourse, Room 540, Bronx, NY 10451														Υ		_
Legal Services NYC - Bronx	349 East 149th Street, 10th Floor, Bronx, NY 10451										Υ				Υ		
LIFT - The Bronx	349 East 149th Street, Suite 500, Bronx, NY 10451					Υ									Υ	Υ	
Lincoln Hospital - Immunotherapy Clinic	234 East 149th Street, 2A5 Clinic-2nd Floor, Bronx, NY 10451				Υ										Υ		Υ
Lincoln Hospital - Teen Center	234 East 149th Street, 1st Floor, Room 1C2, Bronx, NY 10451				Υ										Υ		Υ
Lincoln Medical and Mental Health Center - Child/Adolescent Outpatient Mental Health Clinic Lincoln Medical and Mental Health Center - Mental	234 East 149th Street, 4th Floor, Unit 4A, Bronx, NY 10451 234 East 149th Street, 7th Floor, Unit 7B,												Y		Y	ightharpoons	$\Box$
Health Outpatient Clinic	Bronx, NY 10451												Y		Y	Y	Y
Lincoln Medical and Mental Health Center - WIC Program	234 East 149th Street, 1st floor, New York, NY 10451														ı	Y	Y
Lincoln Medical and Mental Health Center	234 East 149th Street, Bronx, NY 10451							Υ								-+	
Melrose Houses Child Health Clinic	348 East 156th Street, Bronx, NY 10451				Υ	Υ											
Mid-Bronx Senior Citizens Council - Family Preservation Center	1125 Grand Concourse, Bronx, NY 10451										Υ				Υ	Υ	Υ
Mid-Bronx Senior Citizens Council	900 Grand Concourse, (at 161st Street), Bronx, NY 10451						Υ								Υ		
Montefiore Comprehensive Health Care Center (CHCC)	305 East 161st Street, Bronx, NY 10451	Υ	Υ		Υ	Υ											Υ
Morrisania Diagnostic & Treatment Center	1225 Gerard Avenue, Bronx, NY 10452	Υ	Υ		Υ	Υ							Υ		Υ	$\dashv$	Y
Muslim Women's Institute for Research and Development - Community Food Pantry at Highbridge	1363 Ogden Avenue, Bronx, NY 10452										Y				Y		Y
Narco Freedom - Alternatives Program	528 Morris Avenue, Bronx, NY 10451													Υ	$\square$	$\Box$	
Narco Freedom - Neighborhood & Family Community Health Center (Bronx)	324 East 149th Street, Bronx, NY 10451				Υ												Υ
Neighborhood Housing Services of New York City (NHSNYC) - South Bronx Office	848 Concourse Village West, Bronx, NY 10451				V											Υ	
NEOPEDS	800 Grand Concourse, Office # 5, Bronx, NY 10451 1563 Walton Avenue, Bronx, NY 10452				Υ										\ \ \ \ \ \ \ \ \ \ \ \ \ \ \ \ \ \ \	_	Υ
New Settlement College Access Center  New Settlement Community Center	1501 Jerome Avenue, Bronx, NY 10452														Υ	$\dashv$	Υ
New York Metropolitan Martin Luther King, Jr. Center for Nonviolence	576 East 165th Street, Bronx, NY 10456										Υ				Υ	7	
NYC Dept. of Health - STD Control and Prevention Clinic - Morrisania	1309 Fulton Avenue (E 169th St. off 3rd), 2nd Floor, Bronx, NY 10456				Υ										Υ		Υ
NYPCC - Bronx Child and Family Mental Health Center	579 Courtlandt Avenue, Bronx, NY 10451												Υ				
Patterson Houses Senior Center	308 East 145th Street, Bronx, NY 10451	L													Υ	丁	
Phipps Houses Group - Phipps Opportunity Center	3125 Third Avenue, Bronx, NY 10451					Υ					Υ				Υ	耳	Ţ
Planned Parenthood of New York City - Bronx Center	349 East 149th Street, (at Courtlandt Avenue), Bronx, NY 10451				Υ										Y		Y
Planned Parenthood of New York City - Project Street Beat Bronx  Prophytorian Senior Senior (PSS) Andrew	349 East 149th Street, 3rd Floor, Bronx, NY 10451														Y	$\dashv$	Υ
Presbyterian Senior Services (PSS) - Andrew Jackson Neighborhood Center Presbyterian Senior Services (PSS) - Highbridge	325 East 156th Street, Bronx, NY 10451  1181 Nelson Avenue, 2nd floor, Bronx, NY														Y	Y	_
Neighborhood Center  Project Renewal - Leona Blanche House	1181 Nelson Avenue, 2nd floor, Bronx, NY 10452 960 Tinton Avenue, Bronx, NY 10456														Y		$\perp$
Puerto Rican Family Institute, Inc - Bronx Child Preventive Program	3251 Third Avenue, 3rd Fl., Bronx, NY 10456														Y	$\dashv$	$\dashv$
Safe Horizon/44th Precinct - Bronx Domestic Violence Department	2 East 169th Street, Bronx, NY 10452														Υ	$\dashv$	
Salvation Army - Citadel	425 East 159th Street, Bronx, NY 10451														Υ	Υ	
Sauti Yetu Center for African Women, Inc.	2417 3rd Avenue, Bronx, NY 10451										Υ				Υ	$\Box$	_]
SEBNC - After School Program	955 Tinton Avenue, Bronx, NY 10456	<u> </u>													Υ		_
SEBNC - Best of Me Day Habilitation Program	751 East 161st Street, Bronx, NY 10456														Υ		

Organization	Address	Dental	Vision	Adult Day	Health center	nsurance	Home Health	Hospital	Vursing Home	Prescription drug	Immigration	Mental Health-IP	Mental Health-OP	Substance Use	Social Services	Financial	Wellness/
SEBNC - Leisure Time I & II, Accent Cafe Recreation	3289 Third Avenue, Bronx, NY 10456													,	Υ	$\Box$	
Programs																ш	
SEBNC - Leisurely Yours After-School Program SEBNC - United Day Habilitation Program	3289 Third Avenue, Bronx, NY 10456 3289 Third Avenue, Bronx, NY 10456												Υ		Y	$\vdash\vdash$	
SEBNC - Youth Activity and Night Center	955 Tinton Avenue, 1st Floor, Bronx, NY 10456												•		Y		
Service For The Underserved, Inc. (SUS)- Central	1600 Macombs Road, Bronx, NY 10452													Υ	Υ		
Admissions for Substance Abuse Treatment Steinway Child and Family Services - Courtlandt	522 Courtlandt Avenue, Bronx, NY 10451												Υ				
Avenue Clinic SUS/Palladia - Comprehensive Treatment Institute -	1366 Inwood Avenue, Bronx, NY 10452													Υ		$\vdash$	
Bronx The Bronx Health Link	851 Grand Concourse, Room 914, Bronx, NY														Υ		Υ
The Dennelisse Corporation - Bronx Office	10451 349 East 149th Street, Suite 605, Bronx, NY														Υ		
The Momentum Project - The Church of God of	10451 85 East 165th Street, Bronx, NY 10452														Υ		Υ
Prophecy The Neighborhood Association for Inter-Cultural	1075 Grand Concourse, Suite 1B, Bronx, NY														Υ	Υ	
Affairs (NAICA) University Behavioral Associates - Supporting Healthy	10452 334 East 148th Street, 2nd Floor, Bronx, NY														Υ	$\vdash \vdash$	Υ
Relationships Program	10451																ſ
University Consultation and Treatment Center - Ehrlich Apartment Program	1020 Grand Concourse, Suite 7, Bronx, NY 10451				, .										Y		
Urban Horizons Family Health Center - COMPASS Program	50 East 168th Street, Bronx, NY 10452				Υ	Υ									Υ		Υ
Volunteers of America - Eden House	50 West Mount Eden Avenue, Bronx, NY 10452														Υ		
We Stay/Nos Quedamos, Inc. West Bronx Recreation Center	754 Melrose Avenue, Bronx, NY 10451 1527 Jesup Avenue, Bronx, NY 10452														Υ	Υ	Υ
WHEDCO - Education and Youth Development	1220 Gerard Avenue, Located within PS/MS														Υ		
·	218, Bronx, NY 10452																
WHEDCO - Family Day Care Microenterprise Network	50 East 168th Street, Bronx, NY 10452														Υ		
WHEDCO - Family Support Program	50 East 168th Street, Bronx, NY 10452														Υ	Υ	_
Woodycrest Center for Human Development, Inc	153 West 165th Street, Bronx, NY 10452														Υ		
Main Office and Work Readiness Program Woodycrest Center for Human Development, Inc	175 West 166th Street, Room 113, Bronx, NY														Υ		
Parent Support and Out of School Time Programs  YMCA of Greater New York - Y Roads Center -	10452 332 East 149th Street, Bronx, NY 10451														Υ	$\vdash$	
Bronx																ш	
Hunts Point- Mott Haven Abraham House	340 Willis Avenue, Bronx, NY 10454	1 1									Υ				Υ		
Abundant Life Tabernacle - Food Pantry	2692 Third Avenue, Bronx, NY 10454										'				Y	Υ	
Acacia Network, Inc La Casa de la Salud/Community Health Center	966 Prospect Avenue, Bronx, NY 10459	Υ			Υ										Υ		Υ
America Works, Inc Back to Work Program - Bronx	424 East 147th Street, 3rd Floor, Bronx, NY 10455										Υ				Υ		
ArchCare at San Vicente de Paul Skilled Nursing and Rehabilitation Center	900 Intervale Avenue, Bronx, NY 10459								Υ								
Argus Community - Harbor House I	402 East 156th Street, Bronx, NY 10455														Υ	$\Box$	
Association for Energy Affordability, Inc. (AEA) - Weatherization Assistance Program	105 Bruckner Boulevard, Bronx, NY 10454															Υ	
Baltic Street Advocacy, Employment, and Housing (AEH), Inc Bronx Home Works	369 East 148th Street, Lower Level, Bronx, NY 10455														Υ	Υ	
Baltic Street Advocacy, Employment, and Housing (AEH), Inc Bronx Self-Help & Advocacy Center	369 East 148th Street, Lower Level, Bronx, NY 10455														Υ		
Banana Kelly Community Improvement	863 Prospect Avenue, Bronx, NY 10459														Υ		
Betances Senior Center	607 Concord Avenue, Bronx, NY 10455														Υ		
BOOM!Health - Go Girl!	953 Southern Blvd, Suite 201, Bronx, NY 10459														Y		
BOOM!Health - Prevention and Service Center Bowery Residents' Committee - HomePlus	953 Southern Boulevard, Bronx, NY 10459 357 East 145th St., Bronx, NY 10454														Y	Υ	Υ
Bowery Residents' Committee - SPAN Bronx	500 Bergen Avenue, Bronx, NY 10455														Y		
Bronx Spanish Evangelical Church - Meal Program	800 East 156th Street, Bronx, NY 10455														Υ	Υ	
BronxCare - Tiffany Medical & Pediatric Practice	853 Tiffany Street, Bronx, NY 10459				Υ	Υ										$\vdash \vdash$	Y
BronxWorks - Betances Community Center BronxWorks - E. Roberts Moore Senior Center	547 East 146th Street, Bronx, NY 10455 515 Jackson Avenue, Bronx, NY 10455														Y	$\vdash$	<u>Y</u>
BronxWorks - Employment Services	391 East 149th Street, 5th floor, Rm. 520,														Y	H	
BronxWorks - Family Eviction Prevention Supplement	Bronx, NY 10455 630 Jackson Avenue, 3rd Floor, Bronx, NY														Υ	Υ	
Program	10455															ட்	
BronxWorks - Southern Boulevard	630 Southern Boulevard, Bronx, NY 10455 953 Southern Blvd., Bronx, NY 10459														Y	V	
Cardinal McCloskey Emergency Food Pantry & Family Outreach															Υ	Υ	
Casita Maria, Inc.	928 Simpson Street, 6th Floor, Bronx, NY 10459														Υ		_
Catholic Charities Community Services	402 East 152nd Street, Main Floor, Bronx, NY 10455														Υ	Υ	
Community Healthcare Network - Bronx Health Center	975 Westchester Avenue, Bronx, NY 10459				Υ	Υ							Υ		Υ		Υ

Organization	Address	Dental	Vision	Adult Day	Health center	Insurance	Home Health	Hospital	Nursing Home	Prescription drug	Immigration	Mental Health-IP	Mental Health-OP	Substance Use	Social Services	Financial	Wellness/
Creative Lifestyles, Inc.	67 Bruckner Boulevard, Bronx, NY 10454														Υ		Υ
Dominican Sisters Family Health Services - Bronx  Dominican Sisters Family Health Services - Nursing	279 Alexander Avenue, Bronx, NY 10454 279 Alexander Avenue, Bronx, NY 10454						Y								Υ	Υ	
Department  Early Childhood Services - East Side House Settlement	375 East 143rd Street, Bronx, NY 10454														Υ		Υ
East Side House Settlement - Pre-K/Head Start (Mill Brook Center)	201 St. Ann's Avenue, Bronx, NY 10454														Υ		
East Side House Settlement - Pre-K/Head Start (Mott Haven Center)	375 East 143rd Street, Bronx, NY 10454														Υ		
East Side House Settlement - Pre-K/Head Start (Winifred Wheeler Center)	200 Alexander Avenue, Bronx, NY 10454														Υ		
East Side House Settlement - Social Services	337 Alexander Avenue, Bronx, NY 10454														Υ		
East Side House Settlement - Youth Services	337 Alexander Avenue, Bronx, NY 10454														Υ		
Friends 2 Fathers	391 East 149th Street, Room 414 B-C, Bronx, NY 10455														Υ		
Girls Prep - Bronx Elementary  Goodwill Industries - Bronx Employment Support and Training	681 Kelly Street, Room 205, Bronx, NY 10455 384 East 149th Street, Room 622, Bronx, NY 10455														Y		
Grace Outreach	378 East 151st Street, Fifth Floor, Bronx, NY 10455														Υ		
Harmony at 154 Social Adult Day Care Center	367 East 154th street, Bronx, NY 10454														Υ		
Health People - Community Preventive Health Institute	552 Southern Boulevard, Bronx, NY 10455														Υ		Υ
Hispanic AIDS Forum (HAF) - Bronx	975 Kelly Street, 4th Floor, Suite 402, Bronx, NY 10459													_	Υ		Υ
Homes for the Homeless - Prospect Family Support Center	730 Kelly Street, Bronx, NY 10455														Υ		
Hope Case Management	368 East 148th Street, Bronx, NY 10455														Υ	ightharpoonup	
Institute for Mediation and Conflict Resolution (IMCR)	384 East 149th Street, Suite 330, Bronx, NY 10455														Υ		
JBFCS - South Bronx Counseling Center	412-424 East 147th Street, 4th Floor, Bronx, NY 10455												Υ		Υ		
Latino Youth In Action (LYIA)	975 Kelly Street, Suite 402, Bronx, NY 10459														Υ		
Leon Senior Center Lincoln Recovery Center	735 East 152nd Street, Bronx, NY 10455 545 East 142nd Street, Lower Level, Bronx, NY													Υ	Υ		
Lincolli Recovery Center	10454													'			
Lupus Cooperative of New York - Bronx Division	1070 Southern Blvd., 1st Floor, Bronx, NY 10459														Υ	Υ	
Melrose Mott Haven Senior Center  Mental Health Association of NYC - Family Resource Center - Northern and Southern Bronx	372 East 152nd Street, Bronx, NY 10455 975 Kelly Street, Suite 301, Bronx, NY 10459														Y		
Mental Health Association of NYC - The Adolescent Skills Center	975 Kelly Street, Suite 302, Bronx, NY 10459														Υ		
Mercy Center	377 East 145th Street, Bronx, NY 10454										Υ				Υ		Υ
MHA of NYC - Another Way	975 Kelly Street, Suite 302, Bronx, NY 10459														Υ		
Mitchel Senior Center  Morris Heights Health Center - 137th Street	188 Lincoln Avenue, Bronx, NY 10454 625 East 137th Street, Bronx, NY 10454	Υ				Υ									Y		
Mott Haven Community Partnership	555 Bergen Ave, 4th Floor, Bronx, NY 10455	Ť			ĭ	Ť									Y		_
Narco Freedom - New Beginnings Community	2780 Third Avenue, Bronx, NY 10455												Υ		Υ		
Counseling Center Neighborhood Coalition for Shelter (NCS) - OPTIONS	1323 Louis Nine Boulevard, Bronx, NY 10459														Υ		
Program Neighborhood Coalition for Shelter (NCS) -	401 East 142nd Street, Bronx, NY 10454														Υ		
Transitions Neighborhood Self-Help by Older Persons Project	953 Southern Boulevard, Suite 203, Bronx, NY										Υ				Υ		
(SHOPP) Odyssey House - Outpatient Services	953 Southern Boulevard, Suite 301, Bronx, NY													Υ			
Per Scholas	10459 804 East 138th St., Bronx, NY 10454														Υ	=	_
Police Athletic League - New South Bronx  Presbyterian Senior Services (PSS) - Davidson Neighborhood Center	991 Longwood Avenue, Bronx, NY 10459 950 Union Avenue, Bronx, NY 10459														Y	$\dashv$	Y
Prospect Montefiore Dental Clinic	951 Prospect Avenue, Bronx, NY 10459	Υ															
PSCH - Bronx Assertive Community Treatment (ACT) Team	987 Prospect Avenue, Bronx, NY 10459													Υ		T	
Saint Dominic's Home - Bronx Office	853 Longwood Avenue, Bronx, NY 10459														Υ		
Saint Mary's Recreation Center	450 St. Ann's Avenue, Bronx, NY 10455														.,		Υ
Sebco Neighborhood Senior Center Segundo Ruiz Belvis Diagnostic & Treatment Center	887 Southern Boulevard, Bronx, NY 10459 545 East 142nd Street, Bronx, NY 10454	Υ			Υ	Υ									Υ	Υ	Υ
Services for the Underserved - Adult Day Habilitation Program - 149th Street	391 East 149th Street, Bronx, NY 10455					1									Υ		<u> </u>
Services for the Underserved - South Bronx Day Habilitation Program - 163rd Street	1029 East 163rd Street, 2nd Floor, Bronx, NY 10459														Υ		
Sheltering Arms Children and Family Services - Bronx	500 Bergen Avenue, Bronx, NY 10455														Υ		Υ
SoBRO - Business Development Services	555 Bergen Avenue, Bronx, NY 10455										V				Y	Υ	
SoBRO - Education & Career Development	555 Bergen Avenue, Bronx, NY 10455										Υ				Υ	1	

Organization	Address	Dental	Vision	Adult Day	Health center	nsurance	Home Health	Hospital	Vursing Home	Prescription drug	Immigration	Aental Health-IP	Jental Health-OP	Substance Use	Social Services	Financial	Wellness/
SoBRO - Youth Development Center	555 Bergen Avenue, Bronx, NY 10455	D	_>	₹.	Ţ	2	Ţ	7	_ <	Δ.	150	\$	~	S	Υ	Щ.	_ 5 (
South Bronx Concerned Citizens, Inc.	1019 Avenue Saint John, Bronx, NY 10455														Y	-	
South Bronx Health Center / Center for Child Health	871 Prospect Avenue, (at 161st Street), Bronx,				Υ	Υ									Y	Υ	Υ
and Resiliency	NY 10459				٠	٠ ا									. '	١.	'
South Bronx Health Center Annex - WIC Program	856 Longwood Avenue, Bronx, NY 10459															Υ	Υ
Sports Foundation, Inc.	871 B Westchester Avenue, Bronx, NY 10459														Υ		Y
St. Ann's Corner of Harm Reduction	886 Westchester Avenue, Bronx, NY 10459														Y		Y
St. Ann's Episcopal Church	295 St. Ann's Avenue. Bronx. NY 10454														Y		<u> </u>
St. Anthony Shelter	410 East 156th Street, Bronx, NY 10455														Y		
St. Anthony's Free Medical Clinic	421 East 155th Street, Bronx, NY 10455				Υ												_
St. Luke's Church - Food Pantry	623 East 138th Street, Bronx, NY 10454				•										Υ	Υ	-
The Door - Bronx Youth Center and Academy	412 East 147th Street, 4th Floor, Bronx, NY														Y		
,	10455										V						
The Hope Line	402 East 152nd Street, Bronx, NY 10455			-							Υ				Υ	Υ	
The Osborne Association - Bronx	809 Westchester Avenue, Bronx, NY 10455												Υ		Υ		Υ
UNITAS Therapeutic Community	830 Southern Boulevard, Bronx, NY 10459														Υ		
United Bronx Parents - Casita Esperanza	974 Prospect Avenue, Bronx, NY 10459														Υ		Υ
United Bronx Parents - Headquarters	966 Prospect Avenue, Bronx, NY 10455										Υ			Υ	Υ	Υ	
United Bronx Parents - La Casita III	1006 East 151st Street, Bronx, NY 10455	Ш									Ш			Υ	Υ		
United Bronx Parents - La Casita	834 East 156th Street, Bronx, NY 10455	ш									Ш			Υ	Υ		
United Bronx Parents, Inc Mrs. A's Place	966 Prospect Avenue, Bronx, NY 10459	<b> </b>			Ţ						Ш			Υ			
United Cerebral Palsy of NYC - Bronx Health Care Services	408 East 137th Street, Bronx, NY 10454	Υ	Υ		Υ								Υ		Υ		Υ
Urban Health Plan - Adolescent Health and Wellness Center/Club TIA	960 Southern Boulevard, Bronx, NY 10459				Υ	Υ											Υ
Urban Health Plan - El Nuevo San Juan Health Center	1054 Simpson Street, Bronx, NY 10459	Υ	Υ		Υ	Υ							Υ	Υ	Υ	Υ	Υ
Visiting Nurse Service of New York - Bronx Fatherhood Program	489 East 153rd Street, Bronx, NY 10455														Υ		
Visiting Nurse Service of New York - FRIENDS Program and Clinic	489-493 East 153rd Street, 2nd Floor, Bronx, NY 10455												Υ		Υ		
Workforce1 Career Center - Hunts Point	1029 E 163rd Street, 3rd Floor, Bronx, NY														Υ		
North cost Duove	10459																
Northeast Bronx  Community Action for Human Services - Main Office	2005 Ladaviak Avanua Brany NV 10460	1 1		-		1	1								Υ		
East Haven Nursing and Rehabilitation Center, LLC	2225 Lodovick Avenue, Bronx, NY 10469 2323 Eastchester Road, Bronx, NY 10469								Υ						<u> </u>		
Eastchester Rehabilitation & Health Care Center,	2700 Eastchester Road, Bronx, NY 10469								Y							$\Box$	
LLC Gold Crest Care Center	2316 Bruner Avenue, Bronx, NY 10469								Υ								
Jacobi Medical Center - Gunhill Health Center	1012 East Gunhill Road, Bronx, NY 10469				Υ	Υ									Υ		Υ
Kings Harbor Multicare Center	2000 East Gun Hill Road, Bronx, NY 10469								Υ								
Montefiore Medical Group - Astor Avenue Pediatrics	1500 Astor Avenue, Bronx, NY 10469				Υ	Υ											Υ
Montefiore Medical Group - Burke Avenue Office	941 Burke Avenue, Bronx, NY 10469				Υ	Υ											
Montefiore Medical Group - Williamsbridge Family Practice	3011 Boston Road, Bronx, NY 10469				Υ	Υ											Υ
Morris Park Nursing Home Neighborhood Housing Services of New York City	1235 Pelham Parkway North, Bronx, NY 10469 1451 East Gun Hill Road, 2nd Floor, Bronx, NY								Υ							Υ	
(NHSNYC) - North Bronx Office  New York Urban League - Bronx Employment	10469 3008 Eastchester Road, Bronx, NY 10469														Υ	$\dashv$	
Services Pelham Parkway Nursing Care and Rehab Center,	2401 Laconia Avenue, Bronx, NY 10469								Υ						$\dashv$	$\dashv$	
LLC Puerto Rican Family Institute - Intermediate Care	3050 Laconia Avenue, Bronx, NY 10469														Υ	$\dashv$	
Facility I  Regional Aid for Interim Needs (RAIN) - Boston East	3450 Boston Road, Bronx, NY 10469														Y	$\dashv$	
Senior Center  Regional Aid for Interim Needs (RAIN) - Eastchester	1246 Burke Avenue, Bronx, NY 10469														· Y		
Senior Center																ightharpoonup	
Sue Ginsburg Senior Center	975 Waring Avenue, Bronx, NY 10469	$\vdash$			_						$\vdash \vdash$				Υ		
United Cerebral Palsy of NYC - Bronx Children's	1770 Stillwell Avenue, Bronx, NY 10469					l									Υ		l
Program United Cerebral Palsy of NYC - Overnight Respite	1822 Stillwell Avenue, Bronx, NY 10469	$\vdash$		$\dashv$											Υ	$\dashv$	-
Program Urban Neighborhood Educational Technology for You,	3480 Seymour Avenue, Bronx, NY 10469			$\dashv$											Υ	$\dashv$	$\dashv$
Inc. Workmen's Circle Multicare Center	3155 Grace Avenue, Bronx, NY 10469			$\dashv$					Υ						$\dashv$	$\dashv$	_
Pelham- Throgs Neck	· ·																
AHRC - Howard Haber Early Learning Center	2300 Westchester Avenue, Bronx, NY 10462														Υ		
Bronx Center for Rehabilitation and Healthcare, LLC	1010 Underhill Avenue, Bronx, NY 10472						Υ		Υ								
Bronx Jewish Community Council - Pelham Parkway	2157 Holland Avenue, Bronx, NY 10462														Υ	Υ	-
Community Service Center and Food Pantry	, , , , ,															. 1	
Bronx River Senior Center	1619 East 174th Street, Bronx, NY 10472														Υ		
Catholic Guardian Services - Westchester Ave. Office	1990 Westchester Avenue, 1st and 2nd Floors, Bronx, NY 10462														Y		Υ
CUNY Preparatory School	2122 White Plains Road, Bronx, NY 10462	$\vdash$		-+							$\vdash$				Υ	$\dashv$	$\dashv$
Grandparents Advocacy Project (GAP)	1595 Metropolitan Avenue, Bronx, NY 10462	$\vdash$									$\vdash$				Y	$\dashv$	-
Healthy Families Parkchester	1990 Westchester Avenue, 2nd Floor, Bronx,	H				t					П				Ÿ	-t	Υ

Organization	Address	Dental	Vision	Adult Day	Health center	Insurance	Home Health	Hospital	Nursing Home	Prescription drug	Immigration	Mental Health-IP	Mental Health-OP	Substance Use	Social Services	Financial	Wellness/
	NY 10462																
JASA - East Bronx Case Management	1354 White Plains Road, Bronx, NY 10462														Υ		
JASA - Van Cortlandt Senior Center	3880 Sedgewick Avenue, Bronx, NY 10462														Υ		
Mechler Hall Senior Center	2158 Watson Avenue, (entrance behind church in the basement), Bronx, NY 10472														Υ		
Montefiore Medical Group - Bronx East	2300 Westchester Avenue, Bronx, NY 10462	Υ	Υ		Υ	Υ											
Montefiore Medical Group - Castle Hill Family Practice	2175 Westchester Avenue, Bronx, NY 10462				Υ	Υ											Υ
Montefiore Medical Group - White Plains Road	2100 White Plains Road, Bronx, NY 10462				Υ	Υ											
Muslim Women's Institute for Research and Development - The Benedict Avenue Community Food Pantry	2044 Benedit Avenue, Bronx, NY 10462														Υ	Υ	
Office of Adult Career and Continuing Education Services (ACCES) - Vocational Rehabilitation (VR)	1215 Zerega Avenue, Bronx, NY 10462														Υ		
Parkchester Enhancement Program (PEP) for Seniors NORC Program	1525 Unionport Rd., Apt. #ME, Bronx, NY 10462														Υ		
Rebekah Rehab & Extended Care Center	1070 Havemeyer Avenue, Bronx, NY 10462								Υ								
Regional Aid for Interim Needs (RAIN) - One Stop Program	1380 Metropolitan Avenue, Bronx, NY 10462														Υ		
Regional Aid for Interim Needs (RAIN) - Parkchester Senior Center	1380 Metropolitan Avenue, 2nd Floor, Bronx, NY 10462														Υ		
Services for the Underserved - Lydig Avenue	708 Lydig Avenue, Bronx, NY 10462														Υ		
South Bronx Educational Foundation - Rosedale Center	1724 East 174th Street, Bronx, NY 10472														Υ		
St. Barnabas Hospital - Bronx Park Medical Pavilion	2016 Bronxdale Avenue, Bronx, NY 10462	Υ	Υ		Υ												Υ
St. Paul's Evangelical Lutheran Church - Food Pantry	1891 McGraw Avenue, Bronx, NY 10462														Υ	Υ	
United Cerebral Palsy of NYC - Harbor Residence	2190 Barnes Avenue, Bronx, NY 10462														Υ		
Urban Health Plan - St. Lawrence Community Health Center	1764 Westchester Avenue, (Corner of St. Lawrence Avenue), Bronx, NY 10472				Υ	Υ											Υ
Volunteers of America - Commonwealth Veterans' Residence	1150 Commonwealth Avenue, Bronx, NY 10472														Υ		
YMPJ - Center for Education for Liberation	1384 Stratford Avenue, Bronx, NY 10472										Υ			Ì	Υ		
YMPJ Center for Community Justice (CCJ)	1384 Stratford Avenue, Bronx, NY 10462										Υ			İ	Υ		
YMPJ Center for Wellness	1384 Stratford Avenue, Bronx, NY 10472																Υ

## **Appendix 5. User Survey Instrument**

Date:	
Facility:	
Location:	
Staff Initials:	
Assisted	Self-Administered

## NYC Health and Hospitals Corporation Community Health Needs Survey

The New York City Health and Hospitals Corporation (HHC) is conducting this survey as part of a community health needs assessment. The information that you provide will help HHC to better serve you and members of your community.

The survey is voluntary and confidential. You do not have to complete the survey, and you can skip questions you do not want to answer. Your name will not be written on the survey, and we will not be able to connect your answers to you personally.

It will take about 15 minutes to complete this survey. In appreciation of your time and effort, you will receive a \$5.50 MetroCard for completing this survey.

1. In general, wou	uld you say that	your health is:	
□ Excellent	□ Good	□ Fair	□ Poor
2. Do you currently	y have health ir	nsurance?	
□ Yes	□ No	□ Don't Know	v
2a. <u>If yes</u>	, what type of i	nsurance do yo	ou have?
□ Private □□ADAF	are e insurance thro e insurance thro or other NY St	ough the NY Sta tate AIDS Insura	yer or my spouse's employer ate Exchange (Obamacare) rance Assistance
<ul><li>3. Have you seen example, for an  ☐ Yes</li></ul>	•	up or for a medi	ular doctor in the past 12 months for a visit (for lication refill)?  □ Prefer not to answer
4. Have you seen □ Yes	a dentist in the □ No	e past 12 month □ Don't know	
5. Do vou have ch	ildren under the	e age of 18 livin	na with you?

☐ Yes	$\square$ No
	5a. If yes, are you able to get an appointment with your child's doctor when you need
	to?
	□ Always
	□ Sometimes
	□ Never

6. Based on your experience with your family, friends, and neighbors, please rate each of the following health issues based on how serious and/or widespread they are *in your community.* 

	Very serious	Somewhat serious	Not serious	Don't know / Not applicable
Heart disease, high				
cholesterol, stroke				
Cancer				
Diabetes				
Asthma and other				
breathing issues				
Hypertension/ high blood				
pressure				
Violence				
Mental illness and				
psychiatric disorders				
Dementia including				
Alzheimer's				
Obesity				
Premature births, low birth				
weight				
HIV, Hepatitis, STDs				
Alcohol and/or drug use				
Smoking				

☐ Yes ☐ No	to eat?	
8. Have you encountered any of the following challenges when seek care?	ing or obtaini	ng health
	Yes	No
Barriers related to finances, such as the cost of co-pays, not having insurance, or not being able to take time off from paid work to see your doctor.		
Barriers related to accessing healthcare, such as not having transportation, or not being able to get a timely appointment.		
Barriers related to culture, language, or religion, including concerns that you may experience stigma or discrimination by your healthcare providers.		
., ,		
9. Have you been to the emergency room in the last year?    Yes	instead of vi	siting your
Finally, we'd like to get some background information.		
10. What is your ZIP code:		
11. How old are you?		
12. What do you consider yourself?		
<ul><li>□ Female</li><li>□ Male</li><li>□ Transgender</li><li>□ Prefer not to answer</li></ul>		
13. What is your race/ethnicity?		

<ul> <li>□ White</li> <li>□ Black or African American</li> <li>□ More than 1 race</li> <li>□ Asian, specify:</li> <li>□ Hispanic or Latino/a, specify:</li> <li>□ American Indian or Alaskan Native</li> <li>□ Prefer not to answer</li> </ul>	, , , <u> </u>	
14. Were you born outside of the U.S.?  □Yes □No □Prefer not to answer		
14a. If yes, in what country you	were born?	
15. In what language do you prefer to rec □ English □ Spanish □ Arabic □ Chinese (Mandarin, Cantonese, or o □ Korean □ French □ Other, specify:	☐ Haitian/French Creole ☐ Hindi ☐ ☐ Italian ☐ ther) ☐ Prefer not to answer	
16.In the past year, have you gone anywl	here else to receive healthcar	·e?
□ □Yes □ □No		
If ves where		

17.	What is it about [FACILITY] that you like the MOST? (Check all that apply)    Physicians   Nurses   Clerical Staff   Social Services   Location   Hospital Environment   Wait time   Language/Interpretation Services   Other
18.	What is it about [FACILITY] that you like the LEAST? (Check all that apply)    Physicians   Nurses   Clerical Staff   Social Services   Location   Hospital Environment   Wait time   Language/Interpretation Services   Other
19.	How likely are you to recommend [FACILITY] to your family and friends?  Uery likely
20.	How long have you have lived in your current neighborhood:  □Less than 1 year  □1-5 years  □6-10 years  □More than 10 years
	What is your sexual orientation?  Straight/heterosexual Gay, lesbian or homosexual Bisexual Other (please specify) Prefer not to answer

22a. If yes, Name of your primary care provider:				
	fallanda a aball			
3. When being discharged, are you concerned about the	Yes	enges: No		
Medical condition(s)				
Family support				
Access to Home care				
Access to medications				
Access to medical care				
Access to mental health services				
Access to affordable housing				
Access to health insurance				
Financial Barriers				
Access to housing adapted for your disability needs				

22. Do you know who your primary care provider is?

□□Yes □□No

Transportation

## **Appendix 6. Survey Instrument for Community Advisory Boards and Hospital Leadership**

Based on your experience with your family, friends, and neighbors, please rate each of the following health issues based on how serious and/or widespread they are in your hospital community.

	Very serious	Somewhat	Not serious	Don't know / Not
		serious		applicable
Heart disease, high				
cholesterol, stroke				
Cancer				
Diabetes				
Asthma and other				
breathing issues				
Hypertension/ high blood				
pressure				
Violence				
Mental illness and				
psychiatric disorders				
Dementia including				
Alzheimer's				
Obesity				
Premature births, low birth				
weight				
HIV, Hepatitis, STDs		_		
Alcohol and/or drug use				
Smoking				